

# Shire of Wyndham East Kimberley Trails Master Plan

FINAL REPORT | 11 October 2017





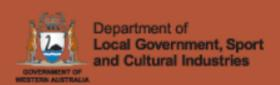
### **Acknowledgements**

The Wyndham East Kimberley Trails Master Plan has been prepared by TRC Tourism Pty Ltd (www.trctourism.com) for the Shire of Wyndham East Kimberley.

Authors: Chris Halstead, Janet Mackay.

### Disclaimer

Any representation, statement, opinion or advice, expressed or implied in this document is made in good faith but on the basis that TRC Tourism is not liable to any person for any damage or loss whatsoever which has occurred or may occur in relation to that person taking or not taking action in respect of any representation, statement or advice referred to in this document.







Department of Local Government, Sport and Cultural Industries
Department of Primary Industries and Regional Development

# **Contents**

Execu	Executive Summary	
<u>1</u> <u>In</u>	troduction	1
1.1	Purpose of the Master Plan	1
1.2	What are Trails	1
1.3	Trends in Trails Use and Development	3
1.4	Benefits of Trails	3
1.5	State Strategic Trail Blueprint	4
1.6	Trail Classification	5
2 <u>Pl</u>	anning Context	6
2.1	Land Use	6
2.2	Shire Land Use Planning	8
2.3	Economic Development	9
2.4	Tourism Planning	10
3 De	emand for Trails	12
3.1	Local Residents	12
3.2	Visitors to the Shire	13
<u>4</u> <u>Cu</u>	urrent Situation	15
4.1	Current Trails and Trail Use	15
4.2	Strengths and Challenges	20
4.3	Opportunities	22
<u>5</u> <u>Vi</u>	sion for the Future	26
5.1	Trail Vision	26
5.2	Guiding Principles	27
<u>6</u> Pr	oposed Trail Development	29
6.1	Kununurra Lakeside Trails - Lily Creek Lagoon to Diversion Dam via Celebrity Tree Park	30
6.2	Celebrity Tree Park to the Pump House West	34
6.3	Lakeside to Equestrian Park, BMX Skills Park and Mirima National Park Mountain Biking	39
6.4	Kayaking and non-motorised water activity	45
6.5	Wyndham	46
6.6	Lake Argyle, Spillway Creek and Ord River	52
7 In	nplementation Plan	53

# **Executive Summary**

# The Shire of Wyndham East Kimberley Trails Master Plan

The Shire of Wyndham East Kimberley initiated a Trails Master Plan to establish a sustainable and strategic approach to providing recreational trails for the use of residents and visitors in the Shire of Wyndham East Kimberley, Western Australia.

The purpose of the Trails Master Plan is to:

- > review the Shire's existing trails network
- provide an evidence based strategic approach for the future development of trails and tracks within the Shire
- provide an evidence based strategic approach for the future development of integrated pathways for bike and pedestrian uses that links key destinations, open space and residential areas within the town sites of Kununurra and Wyndham.

The Master Plan aims at consolidation, further development and sustainable management of the walking and cycling trail network and mountain biking opportunities in and near the population centres of Kununurra and Wyndham.

### **Local Strategies and Plans**

The Shire of Wyndham East Kimberley Local Planning Strategy aims to:

- [enable] the growth and development of tourism and tourism-related opportunities that are appropriate, sensitive and integrated into the natural landscape
- facilitate accessible, safe, walkable town centres that provide environmental, economic, social and lifestyle opportunities and benefits
- preserve the values of natural resources by managing the impacts of land use and development on the environment
- ensure planning decisions value and respect multi-cultural heritage.

The Shire's Lake Kununurra Foreshore and Aquatic Use Plan, prepared in 2006 and updated in 2011, sets out plans for the management, conservation, recreational and tourism use of the lake and foreshore and identified proposals for an extended walking and cycling trail network, the development of bird hides, jetties and areas for canoes/kayaks and hire and tour facilities.

### **Existing Use**

In the Kununurra area walking, running and cycling occur on town paths in the vicinity of Lily Creek lagoon, Lake Kununurra and the Kelly's Knob area and on informal trails in the Lakeside, Packsaddle and Sleeping Buddha areas. The walking trails in the adjacent Mirima National Park appeal to both residents and visitors. Boating and kayaking occurs in Lily Creek Lagoon, Lake Kununurra and the Upper Ord River.

In the Wyndham area walking trails and lookouts on the Bastion Range provide spectacular views of the estuary of the five rivers as well as Wyndham Port and the Kimberley landscape. Formed pathways provide a shared cycling, walking and running experience for locals and visitors between Wyndham and the Port and to the Six Mile Community. The use of the Port to Wyndham section of this trail is currently limited due to extensive damage to the trail surface.

Mountain biking is emerging as a recreation activity around Kununurra. A small but growing group of mountain bikers has been active in mountain bike trail development including the development of the Kununurra Rotary Club Lake Argyle Mountain Bike Trail on leased land at Lake Argyle.

Visitors to Wyndham East Kimberley come to the area to immerse themselves in the unique environment. Trails are an adjunct to the wider visitor experience, enabling access to areas such as Parry Lagoons, Lake Argyle, Mitchell River National Park and pastoral stations. Visitors do not usually come to the Shire specifically for trail experiences.

### Trail Challenges, Strengths and Opportunities

### **Challenges**

## Opportunity

The Shire of Wyndham East Kimberley faces a number of challenges in improving its trail offer including: remoteness, climate, providing trail links to the attractions around the towns, sustainability, the poor condition of some trails, the range of different land owners and partners, having access to adequate funding for trail development and management and the need for effective promotion and information for trails.

The Shire has access to the lake foreshore and the opportunity through innovative design to develop unique trail experiences.

There are increasing mountain biking experiences and opportunities linked to the BMX Skills Park, access to Mirima National Park and Lake Argyle.

Future opportunity for future walking and mountain biking on Crown Lands outside of the town area, these areas are often subject to Native Title. The Shire will be proactive in exploring these future and emerging trail experiences.

There is significant opportunity within the Lake Argyle area to extend mountain biking, explore multi day guided, self-guided and short walks and investigate new kayak and boat trails. The complexity of opportunities for Lake Argyle, Ord River and Spillway Creek requires its own dedicated attention to fully take advantage of future trail experiences and opportunity.

### Strengths

The Shire has a number of strengths that contribute to quality trail experiences including: access to spectacular water settings, the proximity of Kununurra to Lake Argyle and National Parks and the support, awareness and recognition of the social and economic benefits of trails by the Shire, Government Departments, Traditional Owners and the community.

### The Shire of Wyndham East Kimberley Trail Vision

The East Kimberley will be a thriving community where popular and sustainable trail experiences provide residents and visitors with access to adventure, quiet contemplation, Aboriginal culture and scenic beauty.

Wyndham and Kununurra will see the ongoing development of a range of trail experiences that encourage community participation and activity providing enjoyment and wellbeing.

To achieve this vision, the Shire of Wyndham East Kimberley will provide a diversity of trail opportunities including:

- distinctive short trails that showcase the Kununurra and Wyndham landscape and waterside environment to visitors through easily accessible and sustainable trails
- trails that encourage the community to get out and enjoy the Kimberley lifestyle while improving fitness and wellbeing
- a hub for sustainable mountain biking including skill development and a variety of trails to challenge a range of abilities

- trails that encourage use and provide safe, sociable and well used linkages between communities, services and activity
- promoting and fostering a range of remarkable adventure trails across the Kimberley.

# Shire of Wyndham East Kimberley Proposed Trail Development

### **Celebrity Tree Park to Lakeside Footbridge**

The Celebrity Tree Park and its broad grassed areas provide a pleasant open area for unstructured walking and play beneath the shade trees. To the north east of the park the trail runs close to the highway with heavy traffic on one side and a steep eroded slope to Lily Creek Lagoon on the other causing concern and risk to trail users.

The trail experience can be improved through the development of a raised platform along the shoreline and a wetland boardwalk on the waters of Lily Creek Lagoon. The shoreline area and the flat grassed area that adjoins the lagoon in front of the town provide an ideal launching and retrieval site for kayaks and non-motorised craft. The development of the kayak launching and retrieval area would relieve pressure and potential conflicts between users at the Lily Creek Boat Ramp.

The open ground adjacent to the Highway surrounding the significant boab tree (proposed site for a Kununurra Welcome and Visitor Centre) provides an ideal site for a future Trail Head, the hub for Kununurra Trails.

There is a history of antisocial behaviour around the Lakeside Footbridge. A new section of shared use trail proposed to link to the footbridge should be placed where the Highway will be in view and trail users can be seen from the Highway. There should also be clear sight lines along the trail with the trail edges not obscured by vegetation to assist with trail users safety and wellbeing.

### **Celebrity Tree Park to the Pump House West**

From the Celebrity Tree Park it is proposed to develop a trail along the water frontage and through the bushland of the Kununurra Water Reserve to the significant wetlands of the Lily Creek Lagoon via a wetland boardwalk with decking areas and kayak landings.

Beyond the wetland the trail passes through shaded bushland to join the shore of Lake Kununurra and a small creek crossing on a short boardwalk and then to Lakeview Drive. The trail then follows the road side to the Pump House and from there on the raised levee bank to the Swim Beach, the Diversion Dam and to link up with the Highway shared path.

A significant part of this trail is situated on the Kununurra Water Reserve and on areas subject to inundation which adds to the trails attraction. To make this trail environmentally sustainable, low maintenance and have no impact on water quality it is recommended the trail within the water reserve be of a raised platform/boardwalk design constructed off site of reinforced concrete or similar and assembled on site.

# Lakeside to Equestrian Park, BMX Skills Park and Mirima National Park Mountain Biking

Water access is an important theme in the development of trail opportunities in Kununurra. It is proposed to develop a trail circuit around the Lakeside residential area on the Lagoon edge with a significant feature being a wetland boardwalk across the lagoon creek on the western shore of Lakeside.

The wetland boardwalk would provide unique access to Lily Creek Lagoon through a looped walking experience whilst also providing shared use access to the Old Darwin Road thus providing year round access to the BMX Skills Park and other attractions to the south of Lakeside.

There is a commitment from the small but enthusiastic Kununurra mountain bike community to develop trails in the Mirima National Park. The proposal has in principle the support of the Department Biodiversity, Conservation and Attractions, Parks and Wildlife Service subject to environmental, social and cultural heritage assessment.

Mountain biking and other recreational trail access to Mirima National Park from Lakeside and trails linked to the BMX Skills Park south of Lakeside are proposed. The BMX facility would greatly benefit from safe off road/Highway trail access from Kununurra.

# Kayaking and Non-motorised Water Activity

Lake Kununurra, Lily Creek Lagoon and the associated wetlands provide excellent sheltered water for canoeing, kayaking and other activities such as stand up paddle boarding.

The development of defined kayak trails is not recommended however it is important that Information for visitors on locations and kayaking routes is coordinated and provided through visitor centres and information outlets. Information on smart phones and on signs at launching sites would provide visitors and locals with the directions and information on how to enjoy the waterways.

The Ord River overnight kayak trail is an iconic experience which can only develop over time. This experience has the potential to be marketed as a future trail of State Significance. This experience needs to be assessed in the future linked to Lake Argyle trail and visitor experiences that require specific planning.

### Wyndham

The two Bastion trails that link to the Five Rivers Lookout on the Bastion provide great views and an interesting walking experience and should be retained. The trails need upgrading together with improvements to the lower car park including restoration and revegetation to make the area more welcoming. Trail head signs and way marker posts will improve the trail experience and ensure people don't lose their way and enjoy the views without having to look at their feet to avoid tripping.

The repair of the Wyndham Port Path is recommended due to its importance to the local community and further analysis of sustainability surface options needs to be undertaken.

Maintenance of the Six Mile Community Trail is required and recommended together with the replacement of the damaged river crossing.

Further community interest needs to be developed in providing maintenance and stewardship of the trails and further exploration of community interest is required prior to any downhill mountain bike trail on the Bastion.

# Lake Argyle, Spillway Creek and Ord River

Lake Argyle is Western Australia's largest and Australia's second largest freshwater man-made reservoir by volume. The Lake, Ord River, Spillway Creek and the surrounding remote ranges provide the ideal setting for trail based experiences. The area is utilised for walking, water sports, guided overnight walking, mountain biking and for endurance events such as the Lake Argyle Adventure Race, an annual swim, paddle, run and mountain biking race.

Mountain biking takes place on the Rotary Lake Argyle Mountain Bike Track, a 4.95 km moderate grade track overlooking the lake.

Guided wilderness walking take place in the ranges that surround Lake Argyle and guided kayak trips take place from the dam wall to Kununurra.

Many people access the Spillway Creek for walking and fishing both on foot and by vehicle. The Spillway Creek Visitor Area has been closed for many years due to the perceived significant public risk issues associated with the high flows around the outlet from Lake Argyle.

The distance and cost of getting to the East Kimberley and Lake Argyle area by visitors from the capital cities is a constraint on the development of future trail based experiences. There are initiatives being developed to encourage visitors from the capital cities including direct flights from Melbourne, these are expected to commence in 2018.

The Lake Argyle area is a popular recreation destination for the residents of the East Kimberley being 70 kilometres from Kununurra.

The development of a range of successful trails on Lake Argyle, around the hills and ranges and on the rivers outflowing from the Lake requires significant planning and assessment which is beyond the scope of this plan. It is recommended that further investigation and analysis of recreation tourism and trail opportunities be undertaken in the near future for Lake Argyle and the surrounding area.

# 1 Introduction

### 1.1 Purpose of the Master Plan

This Trails Master Plan provides a strategic approach for the provision of recreational trails for use by residents and visitors in the Shire of Wyndham East Kimberley, Western Australia.

The focus will be to provide strategic advice regarding the trail experiences and trail alignments within and around the town sites of Kununurra and Wyndham. Other trail experiences within the large geographical area of the Shire are being addressed through tourism related planning referred to in this plan and some areas such as Lake Argyle have some developing trail opportunities that require further detailed analysis and are beyond the scope of this plan.

The purpose of the Master Plan is to:

- > review the Shire's existing trails network
- provide an evidence based strategic approach for the future development of trails and tracks within the Shire
- provide an evidence based strategic approach for the future development of integrated pathways for bike and pedestrian uses that links key destinations, open space and residential areas within the town sites of Kununurra and Wyndham.

The Master Plan aims at consolidation, further development and sustainable management of the walking and cycling trail network and mountain biking opportunities in and near the population centres of Kununurra and Wyndham to improve the area's liveability and outdoor recreation opportunities at a time of anticipated population growth. These trail developments will also contribute to the Shire's visitor offer and showcasing of the area's significant natural heritage, biodiversity and landscapes.

The Trails Master Plan addresses:

- The current situation of trails in the Shire of Wyndham East Kimberley
- The context, trends and markets in trails in Australia and internationally
- The appropriate mix and standard of trail experiences to be provided to meet market needs (both community and visitors)
- Current events and opportunities for improvement
- Sustainable management, maintenance and partnerships for trail networks
- > Investment needs and opportunities.

### 1.2 What are Trails

The Western Australia Strategic Trails Blueprint 2017-2021 defines trails as pathways or routes that are developed and/or used for commuting and travel, recreation, tourism and appreciation of natural and cultural values.

Trails may be:

- short or long, on land or water
- part of a trail network or a single journey
- used for one activity or shared by several different uses
- primarily used by local residents or form a visitor attraction
- purpose-built paths or routes designated by signage and information.

Many trails are developed as local community infrastructure and as a visitor experience with associated products, services, accommodation and interpretation (TRC 2017)<sup>1</sup>.

Published by the Department of Sport and Recreation, May 2017.

<sup>&</sup>lt;sup>1</sup>TRC 2017. Western Australia Strategic Trails Blueprint 2017-2021, Report for WA Trails Reference Group, TRC Australia,




Image1: Kimberley Wet Season at The Grotto off the Great Northern Highway

### 1.3 Trends in Trails Use and Development

There has been a global increase in the development, use and demand for trails reflecting growth and change in participation in outdoor activity and the trend to experience-based tourism in which visitors seek more immersive and authentic ways to experience people and places. World-wide the development and use of trails for local leisure activities and tourism has been expanding. Trails are now an integral part of the lifestyle of many communities and of many tourism destinations.

Walking and bushwalking as ways of experiencing natural environments have been joined by mountain biking, horse riding and trail running, and the emerging trend of riding electric bikes. The growth of paddling and underwater sports has led to demand for water-based trail facilities, while the popularity of four-wheel driving and off-road trail biking has resulted in development of trails and routes for these activities. Trails also provide ways to experience and interpret cultural features in addition to the natural environment. Art and culture trails inspire the trail user through a progression of art works or cultural features that link to landscape, culture, history or people and can significantly add value to the trail experience.

Many of these new activities have a strong lifestyle and/or adventure focus and have motivated supporters who are closely involved in the development and maintenance of trails and trail events. The provision of well-constructed trails is vital to ensure that these activities are undertaken in a way that protects natural and cultural values and is environmentally and socially sustainable over the long term whilst offering excellent experiences for participants. Consumers are increasingly seeking trails that facilitate their overall enjoyment and appreciation of an area and now expect trails to provide 'total experiences' through the provision of supporting services, visitor products, interpretation and accessible information. The growth in the range of people seeking support to explore natural areas (including growth in the retiree generation) has resulted in development of 'soft adventure' trails and guided or self-guided experience packages that provide information, accommodation, transport and equipment.

People are also using digital technologies (such as smartphones and apps) and social media to access information about trails and record their trail activities. There are increasing expectations for delivery of trail interpretation through digital sources.

### 1.4 Benefits of Trails

Globally the provision of trails has been shown to lead to multiple health, lifestyle, social and economic benefits for communities, including:

- encouraging more outdoor physical activity leading to improved physical and mental wellbeing
- improved lifestyle opportunities
- low cost facilities for recreation accessible to many different groups in the community
- > improved awareness of and appreciation of the natural environment and support for its protection
- economic benefits from employment and business opportunities in trail development, management, maintenance, events and supporting products and services
- > tourism growth to trail destinations with resulting economic stimulus of local economies
- protection and showcasing of natural, cultural and historic areas by providing sustainable access
- improved sustainability of local communities by making them more attractive places to live
- > opportunities for social interaction and development of community identity through participation in trail activities, maintenance and conservation<sup>2</sup>.

<sup>&</sup>lt;sup>2</sup> TRC 2017. Western Australia Strategic Trails Blueprint 2017-2021, Report for WA Trails Reference Group, TRC Australia, Published by the Department of Sport and Recreation, May 2017.

### 1.5 State Strategic Trail Blueprint

The Wyndham East Kimberley Trails Master Plan fits within a State-wide planning structure which guides consistent planning, development and management of trails throughout the State through:

- the Western Australian Strategic Trails Blueprint 2017-2021 which provides broad principles, guidelines and strategies for trail planning, development and management
- State-wide Activity-Based Trail strategies to date for cycling, mountain biking, equestrian and trail bike riding activities
- regional trails master plans and localised trail plans.

### Key strategies in the Blueprint are:

- effective governance to coordinate and facilitate trail development, management and promotion among the range of stakeholders
- consistent and collaborative planning at the state, local and regional levels
- sustainable trail design and maintenance
- a sound knowledge base to assess trail demand, use and impacts; inform management and enable adaptation to changes over time
- community engagement to encourage community stewardship for trails and participation in management
- investment and financing sources to support trail development, management and maintenance
- building greater trail use and awareness through improved facilities, interpretation, events, promotion and marketing
- growing the visitor economy through high quality trail experiences that attract visitors and contribute to business and local economic development.



Image 2: Future Trail Opportunities, West Side of Lakeside

### 1.6 Trail Classification

The WA Strategic Trails Blueprint envisages that trails in the State will be classified according to their state, regional and local significance.

Table 1: Trail Classification

Classification	Attributes
State trail	An extended trail or trail network that is of sufficient quality and with appropriate facilities, products and services to be recognised beyond the State and to attract visitors to WA.
	Significant intrastate and interstate (and some international) visitation, interest and appeal.
	> Showcases the State's significant natural and cultural landscapes.
	> High standard of management and promotion.
	Government priority support at the state and regional level.
	Some trails of State significance have the potential to be developed as world-class trail experiences uniquely representative of Australia's natural and cultural landscape values and attracting international visitation. Such trails (for example Tasmania's Overland Track and Victoria's Great Ocean Walk) are destinations in their own right. They have a high standard of infrastructure and facilities and are supported by high-yield tourism products, accommodation and services.
Regional trail	A major trail or trail network that services a population centre or large regional community, with facilities and services of a standard and appeal that could attract visitors from outside the region.
	> Quality infrastructure and facilities appropriate to the type of trail and use.
	> Supported by viable trail-based and associated regional tourism facilities, products and services.
	> Representative of a region's natural and cultural landscape values.
	> Well managed and promoted.
	Regional government priority support.
Local trails	A trail or trail network that services the local community and provides facilities suited to local use.
	> May also be used by visitors.
	> Infrastructure, facilities, services and programs appropriate to the type of trail and use.
	> Some local trails may have potential for development to regional status.

# **2 Planning Context**

### 2.1 Land Use

### 2.1.1 Overview

The Shire of Wyndham East Kimberley covers an area of 121,000 square kilometres in the far north of Western Australia. The area has a tropical savanna climate with distinct wet and dry seasons. Most of the rainfall occurs in the wet season from November to February when maximum temperatures exceed 40°C and heavy rainfall events are common. In the dry season from April to October average maximum temperatures range from the low to mid 30s with night time temperatures falling to between 15°C and 20°C.

The main towns in the Shire are Kununurra, the Shire's main town developed to service the Ord River Scheme, and Wyndham, the region's historic port town. Kununurra is the community, transport, industrial and commercial service centre and operates as a tourism gateway to the Kimberley (due to its strategic location on the major highway between Western Australia (WA) and the Northern Territory) and a centre for visiting the surrounding areas.

Near Kununurra there are irrigated agricultural areas associated with the damming of the Ord River to create Lake Argyle. Inland there are large pastoral leases, some of which have diversified to support activities such as Aboriginal land management and tourism enterprises. Large parts of the Shire in the north and west are Aboriginal land and conservation reserves. Many of these areas are remote and accessible only by 4WD vehicle, sea or air.

Parts of the Shire, including the areas in and around Kununurra and Wyndham, are subject to multiple land tenure and land and water management arrangements. Tenures include freehold, Crown and Government land and native title.

Land and water managers include the Shire of Wyndham East Kimberley, Department of Biodiversity, Conservation and Attractions, Parks and Wildlife Service, the Department of Water and Environmental Regulation, the Department of Planning, Lands and Heritage (formerly Department of Lands, and Department of Regional Development and Lands), the Department of Transport, the Water Corporation WA and Aboriginal Corporations.

### 2.1.2 Native Title

Native title has been determined over large areas of the Shire. The traditional rights and interests of the native title holders are recognised and protected under the *Native Title Act 1993* and need to be taken into account in the planning and development activities including the terms of any applicable Indigenous Land Use Agreements (ILUA) with native titleholders. Such an agreement, the Ord Final Agreement, was concluded with the Yawoorroong Miriuwung Gajerrong Yirrgeb Noong Dawang Aboriginal Corporation (MG Corporation) for the Miriuwung and Gajerrong country around Kununurra and Lake Argyle.



Image 3: Wyndham Sculptures

### 2.1.3 Conservation Areas

Wyndham East Kimberley has internationally significant terrestrial and marine environmental and biodiversity values and includes some of the world's most pristine landscapes and one of the world's largest wilderness areas. Lake Argyle, Lake Kununurra and the Ord River Floodplain (near Wyndham) are listed as Wetlands of International Importance (as habitat for water birds, fish and other species) under the Ramsar Convention. These Ramsar sites are recognised as matters of national significance under the Commonwealth Government's *Environment Protection and Biodiversity Conservation Act 1999* (EPBC Act) and developments and activities with the potential for significant impact on the sites must undergo assessment and approval processes under that legislation. The Shire has many conservation reserves declared under the WA *Conservation and Land Management Act 1984* including:

- Mirima National Park and the Yoorrooyang Dawang Regional Parks near Kununurra
- Parry Lagoons Nature Reserve south of Wyndham
- > remote parks of the north-west Kimberley including Mitchell River National Park, Prince Regent National Park and Drysdale River National Park
- > existing and proposed marine parks along the coastline.

The area west of Wyndham is also part of the West Kimberley area placed on the National Heritage List under the EPBC Act for its outstanding natural, cultural, historic and scientific values.

In initiatives stemming from the Kimberley Science and Conservation Strategy, the WA Government has committed to create a mosaic of national parks. Aboriginal lands, marine areas and some pastoral leases are also being managed to enhance biodiversity and manage environmental threats.

Traditional Owners are involved in cooperative management of existing and proposed reserves and formal joint management arrangements are proposed. Yoorrooyang Dawang Regional Parks Reserves near Kununurra are already being managed under joint management arrangements with the MG Corporation and DBCA.




Image 4: Kayaking and Canoeing Opportunities - Lagoons off Lake Kununurra

### 2.2 Shire Land Use Planning

The Shire of Wyndham East Kimberley Draft Local Planning Strategy and the associated Draft Shire of Wyndham East Kimberley Local Planning Scheme No 9, which are in the process of being approved, provide a guide for future land use and development with implications for the development and location of trails for local and tourism use. The Draft Local Planning Strategy aims to:

- > [enable] the growth and development of tourism and tourism-related opportunities that are appropriate, sensitive and integrated into the natural landscape
- facilitate accessible, safe, walkable town centres that provide environmental, economic, social and lifestyle opportunities and benefits
- > preserve the values of natural resources by managing the impacts of land use and development on the environment
- > ensure planning decisions value and respect multi-cultural heritage.

Lake Kununurra and the foreshore reserves at Kununurra are an important recreation, conservation and amenity resource for residents and visitors. Lake Kununurra was formed from the flooding of the Ord River between the Ord River Dam at Lake Argyle and the Diversion Dam at Kununurra. The foreshore areas are owned or managed by a variety of agencies including the Shire, the Department of Water, the Water Corporation, the Department Planning, Lands and Heritage, the MG Corporation and DBCA. A number of community organisations and private operators also have leases over portions of the foreshore.

The Shire's *Lake Kununurra Foreshore and Aquatic Use Plan*, prepared in 2006 and updated in 2011, sets out plans for management, conservation, recreational and tourism use of the lake and foreshore. In relation to the potential for trail development, the Plan includes proposals for an extended walking and cycling trail network, the development of bird hides, jetties and areas for canoes/kayaks and hire and tour facilities. Delivery of the Plan's recommendations is part of the Draft Local Planning Strategy and Local Planning Scheme (see above) which includes enhanced pedestrian access to the Lake Kununurra Foreshore and provide for passive recreational and tourism structures (including boardwalks, walking trails, picnic areas) in the area.

In Wyndham the Draft Local Planning Strategy and Scheme propose that detailed planning be undertaken to facilitate redevelopment of the town site. The foreshore at Anthon Landing, a popular recreation, boating and fishing site and a historic heritage location, has been improved including the development of community and tourism facilities based on the recommendations of the Draft Local Planning Strategy. The cycle trail between the Port and Six Mile requires significant upgrading and maintenance.

The Shire of Wyndham East Kimberley is considering the future of the leisure and aquatic centre in Kununurra, which is currently reaching the end of its facility life cycle. The Shire is proactively considering the future location of leisure facilities and the long-term growth of the town. A business case has been endorsed by Shire Council which recognises the need to provide ongoing leisure and aquatic facilities whilst developing the most functional, cost effective and flexible facilities possible. The business case has considered a number of alternatives for both the type of facilities and the location of facilities. East Lily Creek on the eastern side of Victoria Highway bounded by Lily Creek and Mirima National Park has been identified as an appropriate location for future leisure and aquatic facilities in Kununurra. This requires a planning response via structure plans for the areas known as the Kununurra Civic Precinct and the East Lily Creek area.

The East Lily Creek area identified as an appropriate location for urban development, community centres and leisure and aquatic facilities provides opportunity for trail linkages and to assist in finding solutions for pedestrian and cycling crossing of the Victoria Highway sought for mountain biking and other recreational trail access to Mirima National Park from Lakeside and future trails planned for that area. It is anticipated that planning for this facility and development will commence in 2018<sup>3</sup>.

### 2.3 Economic Development

Wyndham East Kimberley is expected to experience economic expansion associated with existing and proposed economic, infrastructure and community planning investment and initiatives. These initiatives include agricultural developments under the Ord East Kimberley Expansion Project and Royalties for Regions funded tourism, housing, recreation facility and transport infrastructure upgrades.

In its 2015 *Regional Investment Blueprint for the Kimberley*<sup>4</sup> the Kimberley Development Commission sets out strategies for regional economic and services development, improvement of employment and education opportunities and sustainable communities with a high level of health, amenity and lifestyle advantages that would attract and retain people in the region. It is envisaged that the scale and quality of community and recreational facilities in the Shire's towns and recreation destinations will be improved to accommodate the needs of this anticipated population growth, as will the design of towns to improve liveability and walkability<sup>5</sup>. The Shire of Wyndham East Kimberley *Strategic Community Plan 2012-2022*<sup>6</sup> aims to improve lifestyle opportunities including through development of a well-connected and maintained network of shared paths, improvement of public parks and increasing access to Lake Kununurra.



Image 5: Kununurra Diversion Dam

<sup>&</sup>lt;sup>3</sup>www.swek.wa.gov.au/Assets/Documents/.../Kununurra\_Draft\_Structure\_Plans.pdf

<sup>&</sup>lt;sup>4</sup> Kimberley Development Commission (July 2015), 2036 and Beyond: A Regional Investment Blueprint for the Kimberley

<sup>&</sup>lt;sup>5</sup> Department of Planning and West Australian Planning Commission (December 2015); Kimberley Development Commission (July 2015)

<sup>&</sup>lt;sup>6</sup> Shire of Wyndham East Kimberley (2012), *Strategic Community Plan 2012-2022* 

### 2.4 Tourism Planning

As a significant contributor to the Shire's economy, tourism development is recognised by the Shire and the Kimberley Development Commission as an important part of the Shire's plans for economic growth.

The *East Kimberley Tourism Plan* <sup>7</sup> provides strategies to strengthen the Shire's tourism sector and increase tourism yield by 2022 through:

- targeting current and potential growth markets
- improving air and road access to and around the Shire
- improving quality and standards
- developing products, infrastructure, services and events that meet the expectations of target markets, including more water based events, Aboriginal cultural products, and eco-tourism products and experiences. Proposals for the development of new trails and trail-related products in the Cockburn Ranges and Ngamoowalem Conservation Park are mentioned.

Image 6: Community Meeting Trails Master Planning Kununurra

In addition to providing infrastructure that increases visitor access and experience quality, as tourism expands infrastructure such as trails and camping areas will be necessary to minimise visitor impacts on conservation values and provide for visitor safety in remote and dangerous environments.

The Shire of Wyndham East Kimberley Draft Local Planning Strategy No 9 and Local Planning Scheme includes provision for future tourism development at Kununurra and Wyndham, Lake Argyle and a number of other designated tourism nodes throughout the Shire.

Lake Argyle is a significant destination for local residents and visitors for sightseeing, land and water based activities and overnight stays at the Lake Argyle Resort. There are some bushwalking and mountain bike trails in the area and remote guided multiday wilderness walks occur in the ranges around Lake Argyle. The Draft Local Planning Strategy and Scheme designates the area as a major tourism node. It is proposed to facilitate tourism expansion at Lake Argyle through exploring enhancement of service provision and reviewing governance arrangements for infrastructure and tourism assets.

A major tourism node is proposed for the Drysdale River Station and minor tourism nodes are proposed for Mitchell Falls and for Honeymoon Bay near Kalumburu and the remote Berkley River coastal resort.

The Kununurra foreshore and waterway directly support a large part of the local tourism industry. Visitors to Kununurra often take advantage of commercial tourism opportunities during their stay. These tourism enterprises, such as caravan parks, tour boat operators and the annual Ord Valley Muster events all contribute directly to the local economy and provide local employment.

<sup>&</sup>lt;sup>7</sup> Kadar Pearson & Partners Pty Ltd (November 2013)



Image 7: Ord River Boat Tours

# 3 Demand for Trails

### 3.1 Local Residents

Wyndham East Kimberley had an estimated resident population of 8,713 people in 2014<sup>8</sup>. The population is concentrated in the towns of Kununurra (which had a resident population of 4,573 people in 2011) and Wyndham (which had 787 people in 2011)<sup>9</sup>. Aboriginal people comprised 34.8% of the Shire's population at the time of the 2011 Census. The Aboriginal population lives in Kununurra and Wyndham and in several Aboriginal towns and settlements, the largest of which is Kalumburu, which had 467 people in 2011.

The Shire also has a significant transient population made up of short term workers and dry season visitors. Town populations are also boosted temporarily during the wet season when flooding makes it difficult to access some Aboriginal communities.

The Shire's population is younger than the WA average<sup>10</sup>. In 2014 an estimated 23.2% of the Shire's residents were aged 14 years or younger; 12% were aged between 15 and 24; 29.5% between 25 and 39.



Image 8: Existing Community Trails Kununurra

<sup>&</sup>lt;sup>8</sup> Australian Bureau of Statistics, Regional Statistics by LGA, 2010-2014: Wyndham East Kimberley, 1379.0.55.001.

<sup>&</sup>lt;sup>9</sup> Department of Planning and West Australian Planning Commission (December 2015), *Kimberley Regional Planning and Infrastructure Framework – Part A: Regional Strategic Planning*.

<sup>&</sup>lt;sup>10</sup> MacroPlan Dimasi (November 2013), *East Kimberley @ 25K*, prepared for the Shire of Wyndham East Kimberley SHIRE OF WYNDHAM EAST KIMBERLEY | TRAILS MASTER PLAN | 11 October, 2017

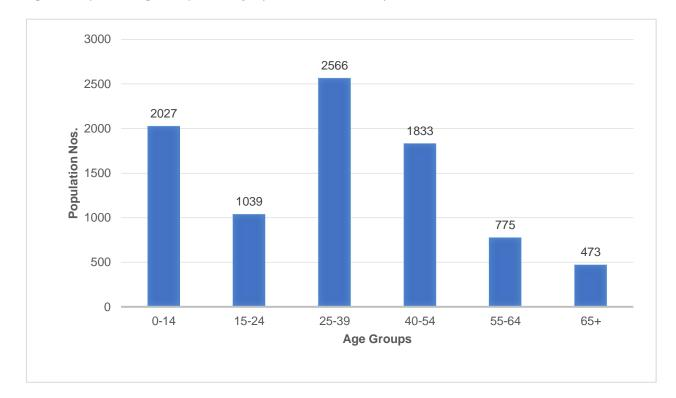


Figure 1: Population Age Groups, Shire of Wyndham East Kimberley<sup>11</sup>

The population of Wyndham East Kimberley is expected to increase stimulated by recent and proposed economic development, infrastructure and community planning investment and initiatives.

The Kimberley Development Commission and the WA Department of Planning project that the population of Wyndham East Kimberley will increase by an average annual growth rate of 3.66% to reach 21,200 people in 2036<sup>12</sup>. Much of this growth will occur in Kununurra, where, as the regional growth centre, the population is expected to grow at 5% annually to reach 15,486 people in 2016<sup>13</sup> while the town of Wyndham will grow more slowly (at 2.2%) to a 2036 population of 1,356. The Shire's 2013 population growth study aims for a Shire population of 25,000 residents by 2041.

### 3.2 Visitors to the Shire

Visiting the Shire of Wyndham East Kimberley is concentrated in the dry season, with most visitors coming to the Shire between May and October. Some visitor tours and destinations are closed in the wet season as they are affected by low visitor numbers or limitations on access due to flooding.

Based on the National and International Visitor Surveys, Tourism WA estimates that the Shire had an average of 107,900 overnight visitors a year for the years ending December 2014 and 2015 (see Table 2). Around 90% of overnight visitation is from domestic visitors – 50% from interstate and 40% from within WA. Holiday or leisure visitors form the largest component of domestic overnight visitors (41%) and a further 16% come to the Shire to visit friends and relatives (VFR). There is also a large business visitor component (36%) linked to the Shire's industries, services and government administration.

<sup>&</sup>lt;sup>11</sup> Australian Bureau of Statistics, *Regional Statistics by LGA, 2010-2014: Wyndham East Kimberley,* 1379.0.55.001.

<sup>&</sup>lt;sup>12</sup> Kimberley Development Commission (July 2015), 2036 and Beyond: A Regional Investment Blueprint for the Kimberley.

<sup>&</sup>lt;sup>13</sup> Kimberley Development Commission (July 2015)

Table 2: Overnight Visitation to Shire of Wyndham East Kimberley, annual average for 2014 and 2015<sup>14</sup>

Visitors	Overnight Visitors		Purpose of Visit				
	Nos.	%	ALOS	Holiday	Business	VFR	Other
Intrastate	43,000	40%	8.2	40,000	35,000	15,500	12,000
Interstate	53,500	50%	8.7	(41%)	(36%)	(16%)	(12%)
International	11,400	11%	No data <sup>15</sup>	10,200	200	300	800
				(90%)	(2%)	(3%)	(7%)
TOTAL	107,900						

The main sources of international visitors to the Shire are Europe and the United Kingdom<sup>16</sup>.

The Shire's domestic overnight visitors are mainly within the working age groups - 37% of domestic visitors are aged 25 and 44 years, and 37% are aged between 45 and 64 years. There is also strong visitation from retired, Grey Nomad visitors. International visitors tend to be somewhat younger than domestic visitors – 19% are aged between 15 and 24 and 37% between 25 and 44.

A large proportion of holiday visitors to Wyndham East Kimberley are on extended drive journeys staying mainly in caravan and camping accommodation. These include Grey Nomads - a mainstay of visitation to the Kimberley and north west WA – who travel with self-contained camping equipment, campervans or caravans. They are either on journeys from the central or eastern States or are Western Australians on trips to escape the southern winter. There is also some shorter stay visitation for family holidays or short breaks from nearby regions and the NT. Some holiday visitors fly into Kununurra and hire a car or join tours or cruises. Business visitors mainly access the Shire by air<sup>17</sup>.

The Shire also attracts seasonal workers who find work commonly between May to September with citrus, melons, and tree planting industries and service industries including tourism. The postcode 6743 makes it an area eligible for backpackers and people wanting to come and travel Australia and to extend their Working Holiday Visa to an Extended Working Holiday Visa.

The East Kimberley Tourism Plan identifies the following target market segments for Wyndham East Kimberley based on Tourism WA's lifestyle-based market segments:

- ▶ Grey Explorers (or Grey Nomads) a vital market that needs to be maintained
- Dedicated Discoverers increasing visitation by this a high yielding group that seeks adventure, nature and eco-tourism experiences and requires improved access and products
- Business and Corporate improved provision for existing, and attracting more, short term visitors undertaking work or corporate activities and who require improved local services, access and spare time activities
- Aspirational Achievers a medium priority, high yielding segment interested in fly/drive, shorter break visits to aspirational destinations and high-end experiences
- Family Connectors a lower priority segment of people living in the region and surrounding areas seeking shorter holiday breaks.

<sup>&</sup>lt;sup>14</sup> Tourism Western Australia (2015), *Shire of Wyndham East Kimberley – Overnight Visitor Fact Sheet, Years Ending December* 

<sup>&</sup>lt;sup>15</sup> Sample size too small to provide an estimate.

<sup>&</sup>lt;sup>16</sup> Tourism Research Australia (2015), *Local Government Area Profiles, 2015 – Wyndham East Kimberley (S), Western Australia*.

<sup>&</sup>lt;sup>17</sup> Information sourced from a 2013 visitor survey in Kadar Pearson & Partners Pty Ltd (November 2013), *East Kimberley Tourism Plan 2022*, Shire of East Kimberley.

# **4 Current Situation**

### 4.1 Current Trails and Trail Use

The Shire's existing trails in and near the main population centres of Kununurra and Wyndham have developed generally in an ad hoc manner. They are however important to residents for recreation, fitness, health and wellbeing and ways to access and explore the landscape and its outstanding natural values.

In the Kununurra area walking, running and cycling occur on town paths in the vicinity of Lily Creek lagoon, Lake Kununurra and the Kelly's Knob area and on informal trails in the Lakeside, Packsaddle and Sleeping Buddha area. The walking trails in the adjacent Mirima National Park appeal to both residents and visitors. Boating and kayaking occurs in Lily Creek Lagoon, Lake Kununurra and the Upper Ord River.

In the Wyndham area walking trails and lookouts on the Bastion Range provide spectacular views of the estuary of the five rivers as well as Wyndham Port and the Kimberley landscape. Formed pathways provide a shared cycling, walking and running experience for locals and visitors between Wyndham and the Port and to the Six Mile Community. The use of the Port to Wyndham section of this trail is currently limited due to extensive damage to the trail surface.

Mountain biking is emerging as a recreation activity around Kununurra. A small but growing group of mountain bikers has been active in mountain bike trail development including the development of the Kununurra Rotary Club Lake Argyle Mountain Bike Trail on leased land at Lake Argyle.

Visitors to Wyndham East Kimberley come to the area to immerse themselves in the unique environment. Trails are an adjunct to the wider visitor experience, enabling access to areas such as Parry Lagoons, Lake Argyle, Mitchell River National Park and pastoral stations. Visitors do not usually come to the Shire specifically for trail experiences.

Other experiences beyond the focus of this Plan include a 2013 proposal to develop a walk in the Cockburn Ranges to be operated as a guided, fly-in, fly-out 2-night gorge adventure guided by Traditional Owners or a 4-night independent walk. Some guided walking tours currently appear to access the Cockburn Ranges gorges.

Other trail experiences within the large geographical area of the Shire are being addressed through tourism related planning referred to in this plan and some areas such as Lake Argyle have some developing trail opportunities that require further detailed analysis and are beyond the scope of this plan. This plan will not be investigating the Lake Argyle trail experiences in detail but recognises the potential for valuable trail based visitor experiences based on the lake, Ord River and surrounding landscape.

The existing trails in the Shire are summarised in Table 3.

There are a number of trail events held within the Shire:

- Lake Argyle Adventure Race
- > Kununurra Half Marathon
- Gibb River Challenge.

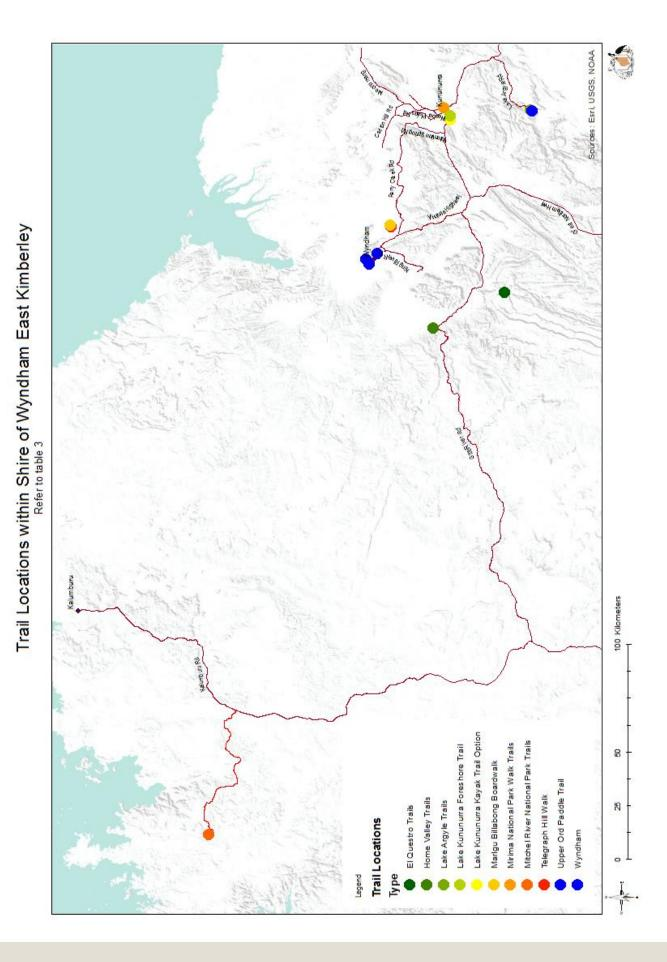


Table 3: Existing trails in the Shire of Wyndham East Kimberley

Location	Trail Description	Condition/Experience
Kununurra	Lily Creek Lagoon to Diversion Dam via Celebrity Tree Park  Bitumen shared path parallel to the Victoria Highway. Includes connection to the Levey Bank Pathway – Swim Beach to Pump House.	A network of shared paths has been proposed for Lake Kununurra Foreshore by the Draft Local Planning Strategy and Scheme.  The current network lacks a safe and useable loop for cyclists and walkers as the shared path follows the highway and is subject to inundation. A section of trail near the town is situated with the Highway close on one side and a steep drop to the lake on the other.  Road access is available on Lakeview Drive and Irrigation Channel Road. Lakeview Drive is not safe for cycling or foot traffic as it is narrow with steep drop offs on both sides of the road edge.  The pathways and the trail on the levee bank provide little shade from the sun.  Pathways adjacent to the town link to pleasant walks in the Celebrity Tree Park but in most other areas are close to the highway, which limits the opportunity for quiet lakeside contemplation.  Trails have little or no access to the water and
		foreshore.
	Town to Lakeside Estate via footbridge over Lily Creek and optional highway path over road bridge	This is popular with locals and is the main pedestrian corridor to the town for shopping and other activities. It is well used during daylight by recreational walkers including dog walkers.
	Shared use access from the town to the residential area of Lakeside and Lakeside Resort and Caravan Park.	The path is somewhat indistinct on the town side of the bridge. There is evidence of anti-social behaviour seen in broken pedestrian lights on the bridge and approaches and shopping trolleys and rubbish in the creek. Trail users often feel uncomfortable on this section of path particularly after dark.
	Kellys Knob Lookout Trail  Access via Kelly Road to the car park and two steep trails to the lookouts	Strong community action established public access to the area around the communication tower.  The trail is popular in the morning and afternoon
	and to the communications tower.	year-round with locals and visitors.
	Excellent views of the town and Mirima National Park in an area well used by walkers and fitness runners who utilise the steep road way and trails.	Step work is not attractive but functional.
	Various trails south east of Lakeside	The area is well used by residents of Lakeside and
	A number of informal trails and vehicle tracks are situated along the bushland run out area of Lily Creek and on the	others, but the informal nature of the trails discourages regular use by those not familiar with the site.

Location Trail Description		Condition/Experience	
	old cattle experimental land currently vested with the Shire.  The area is popular with recreational walkers, dog walkers and mountain bikers.	Serious erosion is evident due to run off from the new subdivision and the Mirima National Park catchment. The flat and sandy nature of the soil makes for challenging trail construction and maintenance.	
	The proposed East Lily Creek Structure Plan proposes new leisure and community facilities and a highway pedestrian and cycling crossing. The new plan provides links to a new subdivided area and Mirima National Park.	Access to the area is not defined through the Lakeview Estate.  The proposed East Lily Creek Structure Plan will provide safe access across Victoria Highway and if planned with trail links will enable mountain biking and walking access to Mirima National Park from Lakeside.	
	Adjacent to the Ord River Kununurra Race Club and Rodeo Grounds  A recreational precinct is being developed on the banks of the Ord River near the equestrian area including BMX, mountain bike skills park and dragon boat racing	The development by Kimberley Action Sports Inc. of a cycling skills park in this area is an important step in developing mountain biking as a popular sport in Kununurra.  Walking takes place to the hill area referred to as the Sleeping Buddha generally by local people who have access on unmarked trails.	
	Horse Trail Riding Guided trail riding is available south of the town adjacent to the Kununurra Race Club.		
Lake Kununurra	Kayaking and non-motorised water activity  Kayaking and other activities (including stand up paddle boarding) occurs on Lake Kununurra, Lily Creek Lagoon and lagoons off the lake in Darram Conservation Park and upstream of Kununurra Race Club.	Water based activity provides a unique experience and guided tours and hire equipment is provided. Visitors are often not aware of the opportunities available.	
Mirima National Park	Gerliwany-gerring Bana Trail  2 km return valley walk through sandstone formations.  Derdbe-gerring Banan Lookout Trail  800 metre return Class 4 (moderate to difficult) walk on a steep trail with views over the Ord Valley and ranges.  Looking at Plants Nature Trail  400 metres interpreted nature trail.  Demboong Bana Gap Trail  500 km return moderate trail with views over Kununurra.	Mirima National Park is an area of 2,067 hectares with spectacular rock formations and abundant wildlife. The park is significant to the Miriwoong people.  The park is 2 km east of Kununurra and is popular for walking, photography and nature observation. It is managed as a day use area.  The park is managed by DBCA in partnership with MG Traditional Owners. There is no approved management plan.  DBCA support the development of mountain biking in the eastern section of the Mirima National Park subject to cultural, heritage and environmental assessment.	

Location	Trail Description	Condition/Experience		
Ord River	Ord River Paddle Trail http://trailswa.com.au/trails/ord-river 45 km paddle journey from the Ord River Dam to Kununurra of moderate difficulty and requiring self-reliance.	The three or four day kayaking experience that follows the Ord River from the Lake Argyle dam wall provides a popular regional trail experience.		
Lake Argyle Resort	Rotary Lake Argyle Mountain Bike Track  4.95 km moderate grade track www.lakeargyle.com/discover-andexperience/mountain-biking	Situated on leased land, the track was built by volunteers from Kimberley Action Sports Inc. with support from Rotary Kununurra, Lake Argyle Resort and Metaland Kununurra.		
Wyndham	Port Path Approximately 4.16 km cycle (shared use) path from Wyndham to the Port of Wyndham parallel to the highway.	The use of the path is currently limited due to extensive damage to the trail surface. The path was proposed for upgrading under the Draft Local Planning Strategy and Scheme. Path upgrading options are provided in the report <i>Dual Use Path Improvements</i> , prepared by Blackwell & Associates for SWEK August 2012.		
	Six Mile Community Trail  Cycle (shared use) 2.5 km path from  Wyndham to the Six Mile Community	This trail is used by the community - including the local football club for fitness training. This path is serviceable and is in better condition than the Port Path. The creek crossing at Six Mile is damaged beyond repair.		
	Walking Trails to the Five Rivers Lookout on The Bastion  Two walking trails loop around the Bastion starting at the quarry car park mid-way (2.6 km) up Hugo Austla Drive.	The trails provide good views of the Five Rivers, the Cambridge Gulf and Kimberley landscape and are an attraction for visitors. The trail routes are obscure due to grass growth and use of rocks as way marking. The trails require maintenance including grade reversal work to reduce erosion and placement of trail head and way marking signs.		
	Trails from the Three Mile Valley and to Five Rivers Lookout  A short walk to waterholes from the picnic area  A walking trail was established from the valley floor to the Five Rivers Lookout (approx. 3.5 km)	The walking trails are overgrown and difficult to identify. Most users take advantage of the Hugo Austla Drive for exercise.  Other than concrete markers at the start there is little in the way of trail way marking and the trails are overgrown.		
Trails Outside of the Study Area or Managed by DBCA				
Parry Lagoons Nature Reserve	Marlgu Billabong Boardwalk Short, wheelchair accessible, interpreted boardwalk and bird hide on the edge of the Ord River floodplain. Telegraph Hill Walk	Parry Lagoons Nature Reserve is 80 km north west of Kununurra and 50 km south east of Wyndham.  The reserve is managed in accordance with the Ord River and Parry Lagoons Nature Reserves  Management Plans 77, 2012 and in cooperation with		

Location	Trail Description	Condition/Experience		
	800 metre interpreted walk through the foundation of the 1914 wireless station, with views of the Ord River floodplain and Parry's Creek.	Balanggarra and Miriuwung Gajerrong Traditional Owners.  The Reserve is managed as a day use area with limited visitor facilities and no formal camping facilities. The Ord River Floodplain is a wetland of international significance (for water birds) under the Ramsar Convention.		
Mitchell River National Park	Punamii-unpuu/Mitchell Falls Walk  8.6 km return Class 5 walk to spectacular waterfall from Mitchell Falls Campground.  River View Walk  2 km return Class 4 walk.  Aunauyu/ Surveyors Pool Walk  2 km return easy to moderate (Class 4) walk.  Little Mertens Falls Walk  1.6 km return Class 3 walk.	This remote park, situated 500 km north west of Kununurra, is accessible only by 4WD vehicle and by boat or air. Road access may be closed in the wet season.  The park is managed by DBCA cooperatively with the Traditional Owners. There is no approved management plan.  A network of walking trails has been established in the main visitor areas. In addition to park camping facilities there is nearby commercial accommodation. Commercial tour /products offered include fly in and 4WD coach tours, scenic flights.		
Private walking trails on pastoral stations and resorts	Examples are:  Lake Argyle Resort (70 km from Kununurra) - www.lakeargyle.com  El Questro Station (110 km from Kununurra) - www.elquestro.com.au  Home Valley Station (120 km from Kununurra) - www.hvstation.com.au			
Unofficial Trails in the region	Kununurra, Wyndham and the surroun utilised by various user groups and me the land manager/owner. Future consi addressed, this may be done by forming overnment agencies, land manager/o	ire recognises that there are a number of unauthorised/ unofficial trails within the urra, Wyndham and the surrounding areas. These unauthorised trails are well by various user groups and members of the community without the approval of ad manager/owner. Future consideration to formalise these trails needs to be sed, this may be done by forming a steering group which could consist of relevant ament agencies, land manager/owners, community groups and other relevant olders who could work through numerous issues such as land tenure.		

### 4.2 Strengths and Challenges

The distinctive features of Kununurra are its lagoon and riverine environments and the rugged nature of the adjacent ranges. Wyndham is steeped in history and the Bastion provides the magnificent views of the Kimberley and the five rivers estuaries. The distinctive natural assets of the Shire provide unique trail experiences providing recreational experiences for visitors and locals.

The visitor focus is the broader attractions of the Kimberley, and Kununurra and Wyndham are generally places that people visit on their way to and from the main attractions. The climatic conditions including hot summers with monsoonal rainfall and distance from large population centres means that trail activity is likely to be limited to local people through the year and visitors during the cooler dry season. For most visitors to the area, it is likely that trails within the study area will contribute to the experience rather than be the core driver for their visit.

The Shire of Wyndham East Kimberley faces a number of **CHALLENGES** in improving its trail offer, including:

### Remoteness

• To attract and keep visitors who are passing through any iconic trails would need to offer an outstanding experience showcasing the unique qualities.

### Climate

•Trails need to be designed and managed to cater for the busy dry season and be robust enough to withstand the hot and wet monsoon season. Trails with natural shade will be popular.

### Effective Trail Links Through and out of Town

• Effective, enjoyable and safe trail links through Kununurra and Wyndham are required, for recreation and exercise, for access to the towns, to the waterside and in Kununurra to Mirima National Park for mountain biking.

### **Sustainability**

•Trails needs to be carefully designed and managed to be compatible with sensitive environments, require minimal maintenance and for the protection of drinking water sources. Trails need to be robust enough to cope with extreme weather, seasonal heavy rainfall, sandy soils and frequent inundation.

### **Governance and Partnerships**

• Development and management of a trail network in the Shire will require coordination and collaboration between the Shire, Traditional Owners, land and water managers and community groups. Effective governance arrangement and community stewardship will assist in the implementation of the Trails Master Plan.

### **Investment and Funding**

 Adequate financial and other resources will be needed for trail development and upgrades to ensure the very best experience, environmental protection and long asset life with minimal maintenance. Small population bases in towns such as Wyndham require financial support to ensure trails and other infrastructure is available to support health, fitness and activity.

### **Effective Promotion**

Trail experiences will need to be effectively promoted and trail head signs and way
marking will need to be maintained to encourage community use and activity and to
attract visitors.

### **Poor Condition of Some Trails**

• Due to the effects of the extremes of weather, periodic inundation and land slippage some trails particularly the Wyndham to Port shared use path have been seriously degraded and would require an expensive whole of trail rebuild.

The Shire of Wyndham East Kimberley has a number of **STRENGTHS** in improving its trail offer, including:

### **Water Side Settings**

 Lake Kununurra and Lily Creek Lagoon provide Kununurra with exceptional water settings and views with the water and water side experiences often under utilised.

### **Proximity to Lake Argyle**

• The unique Lake Argyle environment provides a most remarkable setting for future recreational experiences, the close proximity to Kununurra provides the opportunity for future planning for trail experience that will be closely linked to Kununurra.

### Mirima National Park

•The local parks are a feature of Kununurra and provide locals and visitors with bush and range experiences close to Kununurra. The park provides the setting (approved by DBCA subject to cultural, heritage and environmental assessments) for future Mountain bike experiences.

### **Community Support for Trails**

• The Kununurra community supports trails evidenced through community meetings and trail activity. Support will be particularly important in future trail implementation, maintenance and stewardship.

### **Partnerships and Governance**

• The Shire, Government Departments, Traditional Owner Corporations and other agencies are aware of the benefits that good trails can provide for community health, wellbeing and activity and employment opportunities during construction and maintenance and through provision of trail related services.

### 4.3 Opportunities

Walking, running and cycling are popular forms of recreation and exercise along the existing paths beside the highway. From these paths trail users get the occasional views of Lily Creek Lagoon and of Lake Kununurra. Considering the amount of water adjacent to Kununurra there is very little recreational access to the water. There is a clear desire for recreational access to the foreshore suitably placed trails provide the opportunity to do this.

The Lake Kununurra Foreshore and Aquatic Use Plan identified a strong demand for a foreshore trail network that follows the foreshore rather than the highway; this desire was reinforced during community meetings in Kununurra during February and March 2017.

The community's preference is for a series of walking trails that wrap around the entire Lily Creek foreshore, through the water reserve and caravan parks and on to Swim Beach. 18

The trail experience can be improved by realigning existing trails and creating alternative trails that engage the walker, cyclist and runner with the features of Kununurra. Lily Creek Lagoon and Lake Kununurra provide quiet lakeside contemplation and provide for other recreational activities including fishing and kayaking.

<sup>&</sup>lt;sup>18</sup> The Shire of Wyndham East Kimberley, Lake Kununurra Foreshore and Aquatic Use Plan, SWEK 2011

To access the foreshore and to ensure a good lakeside experience trail design will need to incorporate an innovative approach to trail materials, raised decking and walkways that have little impact on the environment, require little maintenance and are value for money.

The opportunities within the study area include increasing mountain biking experiences linked to the BMX Skills Park development adjacent to Lake Kununurra, within Mirima National Park and at Lake Argyle. Further mountain bike opportunities may develop over time driven by the mountain bike community. As the sport develops this may include a community developed downhill track at the Bastion outside of Wyndham.

Future opportunity for walking and mountain biking may be found on Crown Lands outside of the town area, these areas are often subject to Native Title. These areas will not be detailed within this Plan however it is recommended that the Shire be proactive in exploring these future trail experiences and be engaged with partner agencies in looking at the benefits of emerging trail opportunities.

On water opportunities include kayaking, stand up paddle boarding and other non-motorised water sports. The plan recommends the promotion of the kayaking experiences on the lagoon and lake but due to the numerous opportunities it is recommended that no defined trails be identified but areas and destinations be promoted through brochures, maps and digital technologies such as Apps.

There are significant opportunities within the Lake Argyle Area including extended mountain biking, further multi day guided and self-guided walking, short walks, kayak trails and boat trails both on the lake, Ord River and Spillway Creek. The complexity of opportunities for Lake Argyle requires its own dedicated attention and should be the focus of future trails and visitor planning.

Table 4: Visitor markets for trails in the Shire of Wyndham East Kimberley

Market Segment	Characteristics	Trail Preferences	Potential in Shire of Wyndham East Kimberley
	LO	CAL RESIDENTS	
Local Residents	People with an interest in outdoor activities for recreation, transport, exploring the natural environment and health and activity.  Recreational and sporting groups including future BMX track and skills park.  Mountain Bikers – a small, but growing group that has been active in trail development at Lake Argyle and in and around Kununurra.  The proposed East Lily Creek Structure Plan with new leisure and community facilities and a highway pedestrian and cycling crossing.	Pedestrian and cycling trails to destinations within towns.  A variety of trails for walking, running, horseriding, cycling, mountain biking and water-based activities and for weekend and holiday activities in surrounding areas.	Shared path to Diversion Dam. Wyndham Port Path. Mirima National Park trails. Walking trails at Lake Argyle. Mountain biking trails at lake Argyle. Kellys Knob. Potential Trails to improve walking and cycling linkages in Kununurra and Wyndham. Trails around Lakeside and over the water trail link to Old Darwin Road and to skills park and mountain bike sites. Lily Creek Lagoon and Lake Kununurra foreshore and on water wetland trails.

Market Segment	Characteristics	Trail Preferences	Potential in Shire of Wyndham East Kimberley
Melane			Promotion of kayaking routes and experiences on Lake Kununurra  Development of mountain bike trails around Kununurra including Mirima National Park. Links to future mountain bike trails and to other recreation facilities including the BMX facility and skills park on the lake edge south of Lakeside
VISITORS	Datirad courles and from	Chart and we address law at	Eviating
Grey Explorers	Retired couples aged from around 60 years and over from WA travelling north during the winter or from interstate on extended camping and	Short and medium length trails for sightseeing and exploring on land and water day trips.  Trails suited for people	Existing  Mirima National Park and Parry Lagoon trails.  Celebrity Tree Park paths.
	caravanning trips.	with limited mobility.	Wyndham Bastion short walks.
	May be on fixed incomes and therefore budget conscious.		Lake Argyle bushwalking trails.  Potential
	Tend to be interested in iconic or well-known destinations such as Lake Argyle, the Gibb River Road, Mitchell Falls		Shared use paths Lily Creek Lagoon and Lake Kununurra foreshore and on water wetland trails.  Promotion of kayaking routes and experiences on Lake Kununurra
Dedicated Discoverers	Domestic and international visitors around 35 to 64 years, though they may be younger.  Fly/drive, drive visitors or tour visitors.  Interested in:  discovering new places and people  immersive experiences of nature and culture.  Experiences in the region tend to focus on:  adventure  eco-tourism  Aboriginal cultural experiences  events.	Iconic day walks or water-based trails showcasing natural and cultural features with interpretation and guided options. Possibly part of eco-tourism or adventure packages or tours.  Soft adventure multi-day trails (on land or water) offering 2 to 4 day experiences with quality self-guided and guided options.  May attend trail events if they have an interest in the specific activities such as mountain biking, kayaking, running and the event provides a unique experience.  May require equipment hire.	Existing Lake Kununurra Paddle Trail (multi-day experience). Wyndham Bastion short walks. Potential Shared use paths Lily Creek Lagoon and Lake Kununurra foreshore and on water wetland trails. Promotion of kayaking routes and experiences on Lake Kununurra. Development of mountain bike trails around Kununurra including Mirima National Park.

Market Segment	Characteristics	Trail Preferences	Potential in Shire of Wyndham East Kimberley
Business and Corporate	Domestic visitors travelling for work-related purposes or to corporate events.  Generally stay in Kununurra for 3 to 5 days.	Not a trails-specific market, but will use quality trails close to destinations.  Business visitors require things to do (such as sightseeing) in and close to Kununurra during their free time.  Corporate events seek field trips and team building opportunities.  Equipment hire.	Existing Mirima National Park walks. Kelly Knob. Potential Lake Kununurra Foreshore Trail. Trails at corporate events locations, should such facilities be developed in other locations. Shared use paths Lily Creek Lagoon and Lake Kununurra foreshore and on water wetland trails.
Aspirational Achievers	Domestic visitors between 35 and 64 years.  Likely to come from the east coast and be on short stay visits.  Seek aspirational destinations and resorts which offer unique experiences and indulgence with high-end accommodation, food and wine.	Not a trails-specific market, but will use quality short trails and longer guided trails that offer unique and comfortable experiences.	High-end destinations for this market are currently limited to El Questro and the remote Berkely River resort.  Existing  Walking and horse riding at El Questro.  Potential  Fly in, standing camp guided option for the proposed Cockburn Ranges walk.
Family Connectors	Family holiday groups and VFR visitors from the region and nearby areas in WA and the NT. Most likely to drive.	Short, safe trails (suitable for families and children) for sightseeing and learning about natural and cultural features. Equipment hire.	Existing  Mirima National Park and Parry Lagoon trails.  Lake Argyle walking and MTB trails.  Kellys Knob  Potential  Shared use paths Lily Creek Lagoon and Lake Kununurra foreshore and on water wetland trails.  Promotion of kayaking routes and experiences on Lake Kununurra.  Development of mountain bike trails around Kununurra including Mirima National Park.

# **5 Vision for the Future**

### 5.1 Trail Vision

The East Kimberley will be a thriving community where popular and sustainable trail experiences provide residents and visitors with access to adventure, quiet contemplation, Aboriginal culture and scenic beauty. Wyndham and Kununurra will see the ongoing development of a range of trail experiences that encourage community participation and activity providing enjoyment and wellbeing.

To achieve this vision, the Shire of Wyndham East Kimberley will provide a diversity of trail opportunities including:

- distinctive short trails that showcase the Kununurra and Wyndham landscape and waterside environment to visitors through easily accessible and sustainable trails
- trails that encourage the community to get out and enjoy the Kimberley lifestyle while improving fitness and wellbeing
- a hub for sustainable mountain biking including skill development and a variety of trails to challenge a range of abilities
- trails that encourage use and provide safe, sociable and well used linkages between communities, services and activity
- promoting and fostering a range of remarkable adventure trails across the Kimberley.



Image 9: Wet Season Boab Trees

### 5.2 Guiding Principles

Delivering the Vision is guided by the following principles.

High quality, and diverse trail experiences

- A focus on the management and development of trails for a range of recreational pursuits including walking, running, bike riding and kayaking incorporating:
- high quality sustainable trails, trailheads and signage
- consistency in trail standards across tenures
- consistent design principles for sustainable high quality trails
- trail experiences for different skill levels and abilities that encourage community use and activity
- a focus on a small number of outstanding experiences, rather than a larger number of mediocre experiences
- trails that compliment and encourage sustainable tourism activities

### Sustainability

- Trails will be based on sound, realistic data and assumptions in relation to the long-term financial viability of building, managing and maintaining any trails.
   Trails development will:
- contribute to environmental protection
- meet the needs of the users
- require little maintenance
- minimise conflict between different user groups
- provide the greatest return to the community, whilst recognising the limited resources available

Accessible, safe and well connected trails

 Trails will be accessible to local people and visitors through well planned pathway connections and trail heads. Trails will be designed and maintained to encourage use and will be safe for the user. Trails will link to services, visitor facilities, and recreation. Wyndham and Kununurra will be trail friendly communities.

Good governance and strong partnerships

- Governance arrangements that facilitate effective collaboration between the multiple land owners, partners and stakeholders will be required for trails.
- Good communication with stakeholders and observation of required approval processes will be important in developing trails and experiences.

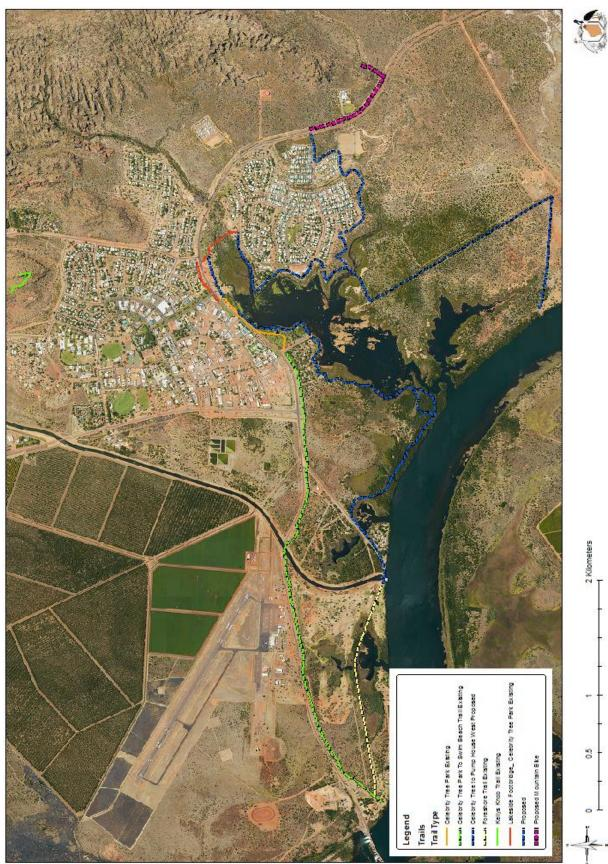
Community benefits

 Trails will encourage social interaction, participation and contribute to improved community physical and mental wellbeing. Trails will provide opportunity for frequent low cost popular outdoor physical activity for all age groups and abilities.



Image 10: Kununurra Celebrity Tree Park

# **6 Proposed Trail Development**



Kununurra Town Trails Development

# 6.1 Kununurra Lakeside Trails - Lily Creek Lagoon to Diversion Dam via Celebrity Tree Park

## Celebrity Tree Park to Lakeside Footbridge

## Description

The Celebrity Tree Park and its broad grassed areas provide a pleasant open area for unstructured walking and play beneath the shade trees. To the north east of the park the trail runs close to the highway with heavy traffic on one side and a steep eroded slope to Lily Creek Lagoon on the other causing concern and risk to trail users.

This section of trail is situated on the road reserve managed by Main Roads Western Australia who share the concern regarding the steep bank and stability and erosion issues. Main Roads are looking at providing engineering solutions to mitigate the erosion through placement of gabion rock walling or similar. It is important that any future works are planned with consideration of future trail users and recommendations from the Trails Master Plan.

The trail experience can be improved through the development of a spur trail leading to a raised platform along the shoreline and via a boardwalk over the waters of Lily Creek Lagoon and then to join the existing trail on the grassed area west of the pump shed.

Before the pump shed the existing trail takes a right angle turn to link up to the Highway and the town. The direction of the trail is good for town access however it is not consistent with the principle of providing a popular shoreline trail experience and a continuation of a shoreline alignment through the pump area is proposed. This general area is dominated by bare ground, the pump shed, and drains from the town to the lagoon.

The shoreline area adjacent to the pump shed and the flat grassed area that adjoins the lagoon provide an ideal launching and retrieval site for kayaks and non-motorised craft. Infrastructure required would include formalising and hardening of the car park, construction of a landing stage which could be attached to the trail boardwalk and information signs. Water weed maintenance would be required to assist water craft movement. The development of the kayak launching and retrieval area would relieve pressure and potential conflicts between users at the Lily Creek Boat Ramp

There is also a large expanse of bare ground adjacent to the Highway surrounding a significant boab tree which has been proposed as the entry to the town and the site for the Kununurra Visitor centre. If this was to proceed the Visitor Centre would be an ideal site for the Kununurra Trail Head, the hub for trails within the town.

There is a bare earth public desire line from the town to the foot bridge to Lakeside indicating user preferences. It is proposed that a new section of trail cross the pump shed area from the 90° bend in the trail and via a low level drain crossing join a new shared use trail and link up with the trail intersection west of the Lakeside Bridge.

Discussions at the community meeting and with the Shire indicate a history of antisocial behaviour in this area and towards the Lakeside Footbridge requiring consideration of appropriate trail design. This new section of shared use trail should follow the grassed area and the existing desire line and be placed where the Highway will be in view and trail users can be seen from the Highway. There should also be clear sight lines along the trail with the trail edges not obscured by vegetation to assist with trail user safety and wellbeing.

Urban trail alignments need to encourage social interaction and provide feelings of wellbeing and thus be popular and well used. By encouraging use and being popular, trails provide the perception of safety and comfort. The trail in this area should incorporate good sight lines, wide avenues and few hidden corners with few surprises. This is often counter to good natural area trail design which seeks to provide new experiences around every corner. These design principles shouldn't however detract from natural trail flow and natural trail aspects that are the feature of good trails.

It is proposed that the trails be shared paths allowing for walking and bicycles and on dry land be constructed from bitumen spray seal over a formed surface. For shared use it is recommended that the trafficable width be at least 2.5 m wide. For sustainability, reduce impact on the lagoon environment and to ensure long life cycles the boardwalk and decking should be constructed of reinforced concrete or similar. It is not anticipated that there will be vehicle use on the boardwalk so heavy reinforcing should not be required.

#### **Demand**

This section of trail leading to the footbridge is one of the most used trails in Kununurra as it provides the pedestrian corridor between Lakeside and the town, predominantly used by local people.

There is demonstrated demand for more access to the waterside by locals and visitors evidenced through the *Lake Kununurra Foreshore and Aquatic Use Plan* and reinforced at community meetings. The unsatisfactory trail alignment adjacent to the Highway puts people off using the trail in the area as does the concerns regarding anti-social behaviour at the footbridge.

Improvements to this area including the on water boardwalk, water craft launching area and the proposed Kununurra Visitor Centre will attract locals and visitors to this site. This will in turn contribute to the community winning back this area from those that create the public concern. This will in turn add to the demand for this area.

There is a strong demand for unpowered water craft use on Lily Creek Lagoon and with further promotion recommended in this plan water craft use may grow. The placement of a launching facility for kayaks and other craft will contribute to interest and growth in this use.

#### Why is it Important?

The improvement to this section of trail is important for public safety as the existing situation where trail users have the Highway on one side and a steep slope to the lagoon is not satisfactory for public safety or as one of the main trail features in the town.

There is great opportunity to change an unpopular trail experience to an attractive on the water experience where locals and visitors can interact with the lagoon. The location for this is also important being adjacent to the main street and the welcome statement to the town which may in future include a visitor centre.

The trail from the Town to the Lakeside Estate is one of the most used trails in Kununurra as it provides the shortest route between the Estate and the Town for shopping and other activities. The trail is also used for recreation as many walkers and bike riders use the trails for access to the Celebrity Tree Park, the dog walking area and to the unformed trails in the bushland south of the Estate for walking, running and mountain biking.

Some walkers also use the road crossing from Casuarina Way to the Highway Bridge and follow the footpath to the Town.

Concern has been expressed about safety and anxiety when crossing the footbridge, particularly after dark and when people are in the swamp area beneath the bridge (mostly during the dry season). The Shire has replaced the path way lights on numerous occasions and on inspection in February 2017 they were all broken.

The comfort and security of trail users is an important consideration and challenge for this area. The approaches to the bridge are clear with good site lines on the Town side however the Lakeside area has some encroaching vegetation which could be trimmed back to improve the views to the end of the bridge to avoid surprise. A more robust lighting system could be considered and improvements to bridge balustrading could provide more reassurance to bridge users.

Improvements to the overall trail system could see greater use which in many cases is the best deterrent to anti-social behaviour. The upgrading of trails to and in the area would see increased use and popularity including mountain biking resulting in more use in this section to cross the creek.

## What needs to be done to deliver the Project?

These proposals sit on land vested in the Shire and on land managed by Main Roads Western Australia. The implementation of this project would be the responsibility of the Shire and coordination would be required between Main Roads and the Shire.

The pump house area is designated as a dog walking area which would require some advice to the community due to change in use for the site.

During community consultation, there was some discussion about the desire from children for swimming areas. Swimming off the boardwalk structure should not be encouraged however where possible the boardwalk should be sited over deeper clear water where there is less likelihood of entanglement in weed or striking the bottom. Further risk assessment will be required by the Shire in the development phase of this project.

The responsibility for the development and maintenance of this initiative rests with the Shire of Wyndham East Kimberley.

#### The project requires:

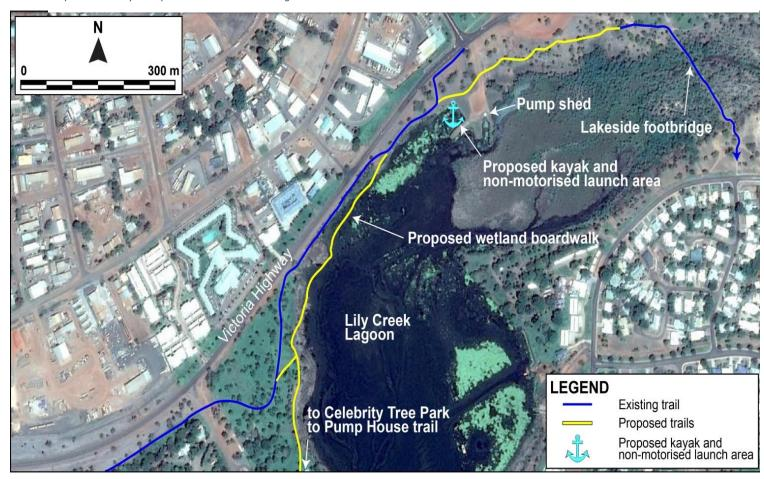
- Class one walking trail (AS 2165.1) with shared cycling use from Lily Creek Boat Ramp through Celebrity Tree Park to link up with on the water boardwalk and from the end of the boardwalk to meet with existing path then from the bend in the path to the foot bridge Recommended spray seal bitumen or similar with gradient grades in accordance with AS 1428 and maximum 7% ramp slope suitable for all trail users.
- > On water boardwalk from the bottom of slope below Celebrity Tree Park to connect with existing trail recommend concrete boardwalk or similar.
- > Low level crossing on the drain above the pump house using concrete boardwalk material.
- Landing deck for kayaks.
- Information and direction signs.
- Proposal will require additional engineering, landscape design and survey for pathway and boardwalk footings and unknown set up costs.
- Proposal for the kayak launching area does not include design and upgrading of the car park area adjacent to the pump house which could be undertaken as part of proposed future visitor centre works.

### **Estimated Cost**

Shared use paths	
<ul> <li>850 m new spay seal path – base material \$26,000 spay seal bitumen \$34,000</li> </ul>	Approx. \$60,000
On the water boardwalks	
320 m concrete boardwalk	Approx. \$320,000
Low level pedestrian crossing over drain	Approx. \$8,000
Kayak landing area	Approx. \$15,000
Engineering, landscape design and survey	Approx. \$10,000
Information signs	Approx. \$2,000
Approximate total for Celebrity Tree Park to Lakeside Footbridge	\$415,000

<sup>\*</sup>cost estimates based on Perth contractor rates and for advice only, further assessments will need to be undertaken through the development of the implementation stage of the Trail Master Plan

Map 6.1 Celebrity Tree park to Lakeside Footbridge



## 6.2 Celebrity Tree Park to the Pump House West

## **Description**

A recurring desire through the consultation process for the *Lake Kununurra Foreshore and Aquatic Use Plan* was for preservation of the foreshore environment, especially the riparian zone and its vegetation with a focus on sustainable eco-development opportunities that did not restrict public access<sup>19</sup>. These views were reinforced through trails master plan consultation with an emphasis on moving trails away from the Highway and where possible provide foreshore trails.

A foreshore route was explored west of the Celebrity Tree Park. The best alignment is from the Celebrity Tree Park via the Boat Ramp area on the Old Darwin Road, through the foreshore area currently held under licence from the Shire to Kimberleyland Holiday Park. The alignment would follow the grassed lagoon edge on the area designated under the licence for public access.

The trail then would travel through the Kununurra Water Reserve (subject to access approval from the Department of Water and Environmental Regulation) in bushland to the lagoon edge where the trail user would experience the wetlands of the Lily Creek Lagoon via 400 metres of boardwalk which could include wide decking areas and kayak landings.

The boardwalk continues through the small bay near the lagoon entrance and joins the bank where the trail proceeds for a short distance through the bush to join the shore of Lake Kununurra. At this point there is opportunity to include a loop which would take Kununurra walkers back to the boardwalk and back to the town if they didn't wish to do the full trail. The ongoing trail passes through shaded bushland to join the shore of Lake Kununurra and to cross the small creek via another short boardwalk. From here the trail travels through low lying land to Kona Inlet where the trail joins Lakeview Drive on the benched area on the bank of the Inlet and passed the Discovery Holiday Park. The trail then follows the road side to the Pump House and from there on the raised levee bank to the Swim Beach, the Diversion Dam and to link up with the Highway shared path.



Image 13: Inundation on Celebrity Tree Park to Diversion Dam Path

<sup>&</sup>lt;sup>19</sup> The Shire of Wyndham East Kimberley, Lake Kununurra Foreshore and Aquatic Use Plan, SWEK 2011 SHIRE OF WYNDHAM EAST KIMBERLEY | TRAILS MASTER PLAN | 11 October, 2017

#### **Demand**

A trail through the Water Reserve will contribute significantly to the Kununurra visitor experience by providing shoreline, wetland experience that is accessible by a range of people. The trail will also provide a range of activities on the boardwalk including fishing, bird and wildlife watching and kayaking activities that are not readily available to locals and visitors because of the limited access to the water.

Local people have made it clear from the *Lake Kununurra Foreshore and Aquatic Use Plan* and through community feedback that recreational access to the shoreline is important and is currently limited. Visitors to Kununurra area have limited access to the shoreline for walking, cycling and enjoying the unique and internationally important wetlands of Lilly Creek Lagoon and Lake Kununurra.

Providing a new shoreline experience would be of interest to a range of visitors who visit and pass through or visit Kununurra. It is anticipated that all market segments would benefit from and use this trail due to its great water based experiences, its relatively short distance from town, the loop trail options and the range of pick up and drop off opportunities.

The existing shared path alongside Victoria Highway is well used by walkers, runners and cyclists however this activity is undertaken next to heavy vehicles, in the full sun and on a path that is subject to inundation leaving the section of trail closed during the wet season. A shared use trail through the bushland and wetlands would be well used and contribute to physical activity by existing users and encourage new participants in activity.



Image 14: Lily Creek Lagoon Edge, Proposed Wetland Boardwalk Area

## Why is it Important?

The existing trail along the Highway provides the shortest distance between two points and is generally well maintained other than a 60 metre section that is subject to seasonal inundation. It is not recommended that any part of the existing trail be decommissioned but be enhanced by the new shared use trail and loop trails running along the wetlands and shoreline.

There is great potential for a shoreline trail experience in this area (subject to approval). The wetland walkway could provide birdwatching, fishing, kayak landing and quiet contemplation through unique and new access to the waters of Lily Creek Lagoon. Options beyond the wetland walkway include a short return loop return trail to Kununurra or a continuation to Lakeview Drive and Kona Inlet.

Trail design and development will be undertaken in a manner that will not lead to the loss of biodiversity or diminish the many ecological, hydrological, cultural or social values and will seek to contribute to wetland values by providing exceptional wetland viewing experiences for visitors.




Image 15: Lake Kununurra Shoreline and Small Creek for Proposed Wetland Boardwalk Crossing

#### What needs to be done to deliver the Project?

The Kununurra Water Reserve is a drinking water source Priority One Protection Area 1 (P1) which overlays a number of land parcels, including Reserve 30211 (the bore field), Reserve 50425 (the foreshore areas between Old Darwin Road (Celebrity Tree Park) and the Pumphouse), and the Discovery Holiday Park (freehold land). The Kununurra Water Reserve is important for the supply of drinking water to Kununurra. The Water Corporation supplies the drinking water to the town (and maintains the bores and treats the water). The Department of Water and Environmental Regulation (DWER) are responsible for managing the P1 area and land uses within this area, to ensure the water quality.

The proposed water side trail and wetland boardwalk between the Celebrity Tree Park and the Pumphouse are principally within or accessed through Reserve 50425 which is vested in DWER and contained within the Kununurra Water Reserve (Priority One Protection Area - P1).

In P1 areas the objective is risk avoidance and any additional land use intensification is not typically supported. Accordingly, any development proposals within the land and along the adjoining foreshore reserve must be assessed for impact on the quality of Kununurra's drinking water source. The Department of Water and Environment Regulation manages the Public Drinking Water Protection Zone and the bore fields that supply the town with good quality drinking water and would need to approve any trail development within this area.

In addition to the approval process there are significant challenges in providing sustainable trails through this area as much of the southern and western area is subject to seasonal inundation. Trails would need to be raised through a combination of raised compacted gravel with spray seal bitumen, duckboards, boardwalks and the wetland walkway. The construction method will be determined however there are innovative and contemporary products that could be utilised that support the principles of environmental protection (Lake Kununurra is an internationally significant wetland protected under the Ramsar Convention), sustainability, long asset life, and low maintenance. Site specific management issues such as control of the reed Cumbungee would need to be incorporated in any on the water design.

The Kimberley Land Holiday Park is licensed to occupy the foreshore of Lily Creek Lagoon, it is a condition of the licence that public access is provided to the foreshore. Access issues should be minimised and consultation should take place regarding trail routes through the Holiday Park.

It is anticipated there will be strong community support for this initiative. Community assistance in stewardship and management of this trail will be important for its success and to assist in reducing any potential impacts on the sensitive water supply area.

To implement this project will require additional engineering, landscape design and cultural heritage and environmental assessment.

The Shire of Wyndham East Kimberley will have responsibility for this project in partnership with the Department of Water and Environmental Regulation, the primary land owner.





Image 16: Examples of Concrete Boardwalk Wetland Trails

#### The Project Requires:

- > 2,400 metres of low level concrete boardwalk across an area subject to inundation 2.0 wide to allow for shared use. No balustrade or fencing required
- > 360 metres of on the water boardwalk (concrete or similar) 2.0 metre wide but with wider sections for seating, fishing and kayak landing. Low separation from the water limiting the need for balustrade and fencing, kick rails will need to be fitted
- > 60 metres of concrete boardwalk on the low lying shared path adjacent to the Highway
- > 400 metres of bitumen spray seal pathway alongside the Holiday Park shoreline including drainage and minor drain crossings
- Proposal will require additional engineering, landscape design and survey for pathway and boardwalk footings and unknown set up costs
- > Trail head signs, digital interpretation including Apps and other technology and safety equipment.

#### **Estimated Cost**

Particular description	
Estimated costs	
2,400 metres of low level concrete boardwalks	Approx. \$1,200,000
60 metres of low level concrete boardwalk on inundated shared path	Approx. \$20,000
360 metres of on the water boardwalk	Approx. \$270,000
400 m of bitumen spray seal pathway – base material &spray seal \$15,000 each	Approx. \$30,000
Engineering, landscape design and survey	Approx. \$30,000
Trail information signs and interpretation	Approx. \$5,000
Approximate total for Celebrity Tree Park to the Pump House West	\$1,555,000

<sup>\*</sup>cost estimates based on Perth contractor rates and for advice only, further assessments will be undertaken through the development of the implementation stage of the Trail Master Plan

Map 6.2 Celebrity Tree Park to Lakeview Drive and Pump House



# 6.3 Lakeside to Equestrian Park, BMX Skills Park and Mirima National Park Mountain Biking

## Description

A focus of this trail plan is to develop high quality and diverse trail experiences for a range of recreational pursuits. The racecourse and associated lands south of Kununurra have been identified as an area of high potential for tourism activities, other sports and public events and possibly a caravan park.<sup>20</sup> This area will have strong trail connections to the town, to Lakeside Residential Estate, to the new subdivisions to the south east of the Estate and to the future recreational themes including BMX Skills Park, Dragon Boat Racing and potential Mountain Biking destinations in Mirima National Park.

There are currently uncoordinated trails around the western side of Lakeside and to the south of the Estate where local people undertake casual recreation activities including running, walking, dog exercising and bike riding. The area to the south is also used for off road motor bike and quad bike riding.

Water access is an important theme in the development of trail opportunities in Kununurra. There are currently random trails to the west of Lakeside that can be improved to provide access for the range of users together with providing non-urban trail access to the trail and recreation facilities to the south. It is proposed to develop a trail circuit around Lakeside on the Lagoon edge and including the public access corridor in the area Licenced by the Shire to the Lakeside Caravan Park.

The Shire of Wyndham East Kimberley is considering the future of the leisure and aquatic centre in Kununurra, which is currently reaching the end of its facility life cycle. The Shire is proactively considering the future location of leisure facilities and the long term growth of the town. A business case has been developed which recognises the need to provide ongoing leisure and aquatic facilities whilst developing the most functional, cost effective and flexible facilities possible. The business case has considered the East Lily Creek area on the eastern side of Victoria Highway bounded by Lily Creek and Mirima National Park.

The East Lily Creek area identified as an appropriate location for urban development, community centres and leisure and aquatic facilities provides both a trail destination and a trail link. It has the potential to provide a solution for pedestrian and cycling access across the Victoria Highway for mountain biking and other recreational trail access to Mirima National Park from Lakeside and trails planned for that area as the East Lily Creek area proposal includes a significant pedestrian crossing facility. It is anticipated that planning for this facility and development will commence in 2018<sup>21</sup>.

A BMX Skills Park facility has been approved for development on the shore of Lake Kununurra which will provide a local focus for biking and other recreation. The BMX facility would greatly benefit from off road trail access from Kununurra.

There is a commitment from the small but enthusiastic Kununurra mountain bike community to develop trails in the Mirima National Park, this proposal has the support of the Department Biodiversity, Conservation and Attractions, Parks and Wildlife Service.

Mirima National Park provides great potential for mountain biking particularly in the central and eastern areas of the park. There is a small but growing interest in mountain bike riding in the community and the commencement of a BMX track on the shore of Lake Kununurra 2-3 kilometres from the park provides a local

<sup>&</sup>lt;sup>20</sup> The Shire of Wyndham East Kimberley, Lake Kununurra Foreshore and Aquatic Use Plan, SWEK 2011

<sup>&</sup>lt;sup>21</sup> www.swek.wa.gov.au/Assets/Documents/.../Kununurra\_Draft\_Structure\_Plans.pdf

focus for biking. Kununurra is not considered as an iconic national mountain biking destination but it has the potential for strong local and developing regional importance.

There is currently no adopted management plan for Mirima National Park therefore future access for mountain biking in the park will be considered based on the merits of the proposal including level of demand and assessment of risk to the cultural, heritage, social and environmental values of the park. Future mountain bike trail development will also be based on the Draft Western Australian Mountain Bike Guidelines (in preparation) which provides a compatibility guide for sustainable mountain bike trails on Parks and Wildlifemanaged land<sup>22</sup>. It is proposed that a mountain bike trail network which may include feeder trails, single track, cross country, all mountain and touring trails be considered for an area of the park with suitable topography and soil and rock type east of the main range.

The mountain bike zone would allow for a range of trail difficulty levels varying from easy to intermediate to difficult. It is not the intention of this plan to identify the exact location for individual trails but it will consider a zoning area identified for future sustainable mountain bike trail construction and will be subject to DBCA policy and approval process. A specific and detailed trail plan will be required for future trail construction utilising mountain bike planning and construction expertise.

Links and access to the BMX track, future recreation activities and mountain bike experiences would benefit from shared use trails from Kununurra through Lakeside and the bushland area to the Lake Kununurra shoreline and Mirima National Park. Appropriate planned trails would provide a range of riders the opportunity to undertake activities safely without having to use the Highway.

Two trail routes are proposed one will utilise existing trails and will incorporate new trail alignments around the western shoreline of the Estate and where possible connecting with Lily Creek Lagoon. The trail will be designed for shared use and will start at the Lily Creek footbridge and connect with a trail junction at the small causeway south of Setosa Pass.

The trail junction near Setosa Pass will also join an urban marked trail option through the Estate that provides access following reserves from Flametree Street via Hibiscus Drive and on to the pathways along Setosa Pass and Gardenia Drive.

Trails south of this area are subject to inundation and are generally on sandy or black soils, both soil profiles are problematic for sustainable trail building. The Old Darwin Road runs in a north west -south east direction west of Lakeside and is virtually disused. This road provides a solid base for trails and other than a few small bog holes during the wet season the trail is the best option for a sustainable trail route. The road is however not directly accessible from Lakeside due to a tributary of Lily Creek running between the road and Lakeside.

It is proposed to provide a trail crossing and wetland trail on the tributary and making the crossing a loop trail from the Lakeside that provides walking opportunities for the people of Lakeside, the town and visitors.

The trail up to the wetland crossing should be a shared use trail designed for a broad range of users, beyond the crossing the trails can be rubble suitable for walkers, mountain bikers and dog exercising.

An additional short cut will be required off the Old Darwin Road to the west towards the BMX and cycling Skills Park and this will be subject to further assessments of suitable alignments and soil type.

Safe and appropriate access for mountain bike riders and other trail users is required to Mirima National Park from the bushland area and across the Highway. The potential development of the East Lily Creek leisure and aquatic centre and urban development would provide a safe pedestrian crossing to access Lakeside. This

<sup>&</sup>lt;sup>22</sup> Department of Parks and Wildlife 2017. *Draft Western Australian Mountain Bike Management Guidelines*, Draft Report for Western Australian Mountain Bike Management Guidelines Working Group,

would be the logical choice for cycling access to Mirima National Park with access to be developed off the Highway to the south where riders can access the park where the park boundary meets the road reserve.

#### **Demand**

A series of linked trails proposed for the area will be designed to be accessible, safe and well connected. The trails will be designed to be popular with local people and will encourage visitors to the town to get on a bike or walk or run the trails with information provided through a series of trail heads.

The desire for water side access has been discussed throughout this plan and this Lakeside wetland trail will add a discrete experience on the small tributary to the lagoon and will be popular.

The access across the water will provide a year round trail route to the BMX and skills park south of the town important for children and adults to access the area without having to rely on vehicle transport or to use the Highway.

## Why is it Important?

Developing rewarding and sustainable trails in the area south of the Estate has some challenges due to the predominantly flat, sandy and erodible landscape. Trail development utilising the wetland crossing will eliminate the building of costly and potentially unsustainable trails south of Lakeside and it will provide the access required for all people to avoid the reliance on vehicle transport.

Attractive trail links to mountain bike and BMX facilities will encourage activity and promote healthy lifestyles.

## What needs to be done to deliver the Project?

The proposed trails are on land under the care and control of the Shire therefor there are minimal approvals required from differing land owners.

Consultation will need to take place with the owners of Lakeside Resort and Caravan Park to ensure smooth passage of trail access on the land licensed by the Shire to the Lakeside resort which is conditional on public foreshore access being provided.

Site assessments to protect cultural heritage and environmental values will be required as part of the trail construction process in this area.

Implementation of this project will require additional engineering, landscape design and cultural heritage and environmental assessment.

The Shire of Wyndham East Kimberley will have responsibility for this project.

Assessment and identification of a car park for trail users will be required; the existing car park on Casuarina Way is the preferred option particularly to avoid congestion in the back streets of Lakeside.

A strong trails focus will be required with the proposed East Lily Creek leisure and aquatic centre and urban development. This will enable safe and reliable access for trail users from the town, over the Highway Bridge and via the footbridge to Lakeside and from trails proposed in this plan.

#### The Project Requires:

- Class one walking trail (AS 2165.1) with shared cycling use from the Lakeside footbridge to the proposed wetland crossing to the Old Darwin Road Recommended spray seal bitumen or similar with gradient grades in accordance with AS 1428 and maximum 7% ramp slope suitable for all trail users. 1,500 metre of bitumen spray seal trail 2.5 wide trafficable width with 2.0 m spray seal surface
- > 4 concrete boardwalk system creek and drain crossings around the western side of Lakeside
- Heavy grade 2.5 m wide quarry rubble trail surface from the Lakeside side of the wetland crossing trail south to circuit Lakeside to Setosa Pass and to the new subdivision including 4 concrete boardwalk system drain and creek crossings 1,400 metres
- > Wetland crossing by a concrete boardwalk structure 350 metres 2.0 wide
- Heavy grade wide quarry rubble trail surface to link wetland crossing to Old Darwin Road 300m 1.2 m wide
- Repair to three sections of the Old Darwin Road
- Heavy grade quarry rubble trail surface to link Old Darwin Road to BMX Skill Park access track 600m 1.2m wide.



Image17: Existing Access and Information Lily Creek Lagoon

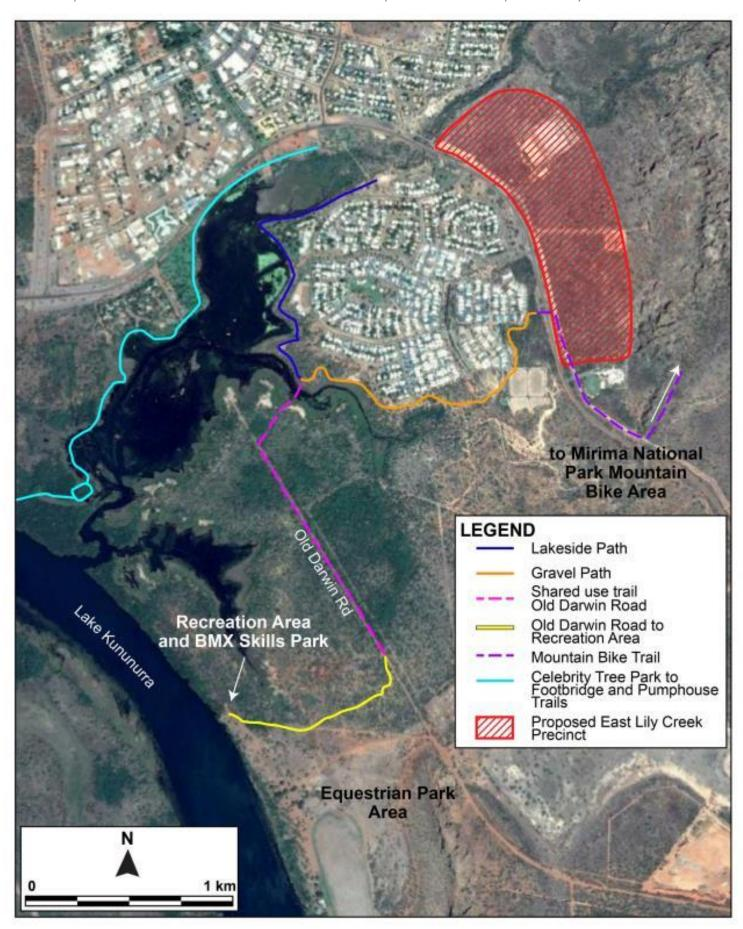
## **Estimated costs**

Lakeside footbridge to wetland crossing	
1,500 metres of bitumen spray seal pathway – base material	\$45,000 spray seal \$60,000
4 creek and drain crossings	\$40,000
This section	\$145,000
Wetland Crossing to Setosa Pass and new subdivision	
1,400 metres quarry rubble track	\$525,000
4 creek and drain crossings	\$40,000
This section	\$565,000
Wetland Crossing and Old Darwin Road	
350 metre concrete boardwalk	\$210,000
300 m quarry rubble track to Old Darwin Road 1.2m	\$6,000
3 sections repair Old Darwin Road	\$4,000
This section	\$220,000
Old Darwin Road to Recreation Area Lake Kununurra Shore	
600 m quarry rubble track to BMX Skill Park 1.2m	\$10,000
This section	\$10,000
Engineering, landscape design and survey	Approx. \$30,000
Trail information signs and interpretation	Approx \$5,000
Lakeside to Equestrian Park, BMX, Skills Park and Mirima National Park Mountain Biking	
Estimated Total	\$975,000

Map 6.3 Lakeside Trails



Map 6.4 Lakeside and Old Darwin Road Trails - Lakeside to Equestrian Park and Proposed East Lily Creek Area



## 6.4 Kayaking and non-motorised water activity

## Description

Lake Kununurra, Lily Creek Lagoon and the associated wetlands provide excellent sheltered water for canoeing, kayaking and other activities such as stand up paddle boarding.

The southern shore of Lake Kununurra including Packsaddle Lagoon that is jointly managed by the Miriuwung Gajerrong Corporation and the DBCA provides excellent kayaking experiences in amongst the snags, overhanging trees and wetlands.

Upstream from the Kununurra Racecourse Elephant Rock and adjacent lagoons, backwaters and inlets provide memorable kayaking experiences that can be combined with an energetic hike to the top of the Buddha escarpment.

Commercial canoe camps and tour rest areas between Spillway Creek and Carlton Gorge are used by customers of commercial tourism companies enjoying either overnight canoeing or sightseeing day and half day trips.

Kayak tours on Lake Kununurra, Lily Creek Lagoon and the adjacent lagoons are available and kayaks and canoes can be hired from a number of places around the lakes.

The introduction of Barramundi fingerlings into Lake Kununurra is establishing a stable fish population which should increase the interest in fishing within the lake which in turn is likely to attract increased numbers of recreational kayak fishers.

#### **Demand**

Experiencing Lake Kununurra, its inlets and wetlands and the more adventurous overnight canoeing trips from Lake Argyle are unique Ord River experiences that will see increased interest from visitors and locals.

The development of a purpose built kayak and non-motorised launching facility east of the Celebrity Tree Park would provide a greater focus on water sports and would build awareness of visitors as to water based opportunities and build demand.

The development of further water based information and opportunity would increase awareness.



Image 17: Ord River, Carlton Gorge

## Why is it Important?

There are opportunities to further promote these non-motorised water based experiences.

The plan does not recommend the establishment of marked kayak trails and considers self-exploration guided by good pre-visit and self-guided maps, Apps and launch site trail signs as the most appropriate way to guide rewarding on water experiences.

## What needs to be done to deliver the Project?

Information for visitors on locations and kayaking routes would need to be coordinated and provided through visitor centres and information outlets. The placement of information signs at boat ramps and nomotorised launching sites could provide visitors and locals with the directions and information on how to enjoy the waterways.

The proposed trail and wetland boardwalk near the entrance channel to Lily Creek Lagoon (see 6.1.1 above) would provide an excellent destination where kayakers could step on to the landing and explore the trails through the bush.

The Ord River overnight kayak trail is an iconic experience which can only develop over time. This experience has the potential to be marketed as a future trail of State Significance. This experience needs to be assessed in the future linked to Lake Argyle trail and visitors experiences that require specific planning.

#### **Estimated Cost**

Promotion	
pre-visit and self-guided maps, apps and launch site trail signs	Approx \$40,000

## 6.5 Wyndham

## Description

The main visitor attractions in Wyndham are the historic port and the spectacular views from the Five Rivers Lookout on the Bastion. Trails provide a small contribution to the Wyndham visitor experience and provide facilities where the community can exercise. For example the Wyndham Port Path, when not damaged provides a safe alternative to the Highway for walking and cycling between the communities.

The Port Path is a 4.2 km cycle (shared use) path from Wyndham to the port running parallel to the Highway. Use of the Port path is limited due to extensive damage to the trail surface caused by flooding, erosion and deposition of material on the path from land slips and run off from the hills above the path.

The path was proposed for upgrading under the Draft Local Planning Strategy and Scheme and a proposal for the upgrading of the path was documented in the report *Dual Use Path Improvements*, prepared by Blackwell & Associates for SWEK August 2012.

In addition to the Port Path the Six Mile Community Trail is a 2.5 km Cycle (shared use) path from Wyndham to the Six Mile Community used generally by local people e.g. the local football club for fitness training. This section of path is serviceable and is in better condition than the Port Path however the creek crossing at Six Mile is damaged beyond repair.

There are walking trails to the Five Rivers Lookout on The Bastion. Two trails loop around the Bastion on the west and east sides starting at the quarry car park mid-way (2.6 km) up the Hugo Austla Drive. The trails provide exceptional views of the Five Rivers, the Cambridge Gulf and Kimberley Landscape.

The trail routes are difficult to follow due to grass growth and the rocks used as way marking are hidden. The gradient is good on the wester trail with average 5.6% whilst the eastern trail has a steeper average gradient of 9%. The trails require some maintenance including grade reversal work to reduce erosion on a section near the lookout on the western trail as the eastern trail is steeper there is more erosion control required and in parts the trail is placed on a drainage line. At times better walking on the eastern trail is off the trail indicating the need for rerouting short sections.

A walking trail from the Three Mile Valley to Five Rivers Lookout was established however there has been little maintenance and the walking trail is now overgrown and difficult to identify.

#### **Demand**

The Port Path and Six Mile Community Trail provides a valuable community resource that with significant maintenance and promotion could encourage activity, recreation and social interaction.

There is some benefit for visitors to Wyndham who may use the Port Path to walk to and from the Port however the use by visitors is considered limited. It is recommended that for community benefit the Port Path be reinstated.

The two trails around the Bastion and to the Five Rivers Lookout provide good experiences (as Class 3 Trails) for visitors picking up on some of the best views. The Trail from Three Mile Valley to Five Mile Lookout has virtually disappeared and would require significant investment to reinstate the trail to an appropriate standard (Class 4). The anticipated use of this trail would not justify the investment of the ongoing maintenance required. A small number of local people use the Hugo Austla Drive for exercise and training for endurance sports utilising the roads steep ascent.

Some interest has been expressed from the mountain bike community to develop a downhill mountain bike trail from the Bastion to the Three Mile Valley. The potential downhill trail would be a good mountain biking experience based on the opportunity for vehicle bike pick up and drop off via the road to the top, the spectacular landscapes, the geology of the area and the gradient. The demand for the downhill trail would need to be demonstrated together with an ability and desire of the community to develop and maintain the trail using community resources. The Shire has care and control and ultimate responsibility for the land and trails and would need to be assured that there is little further impact on the Shires limited resources.

Upgrading of the walking trail from the bottom to the top would need to be developed to sustainable standards and be less than a 10% average slope. In this area this would be problematic as evidenced by the eastern Bastion trail which tends to follow the contour and is not that steep but is suffering from erosion. If the modified sustainable gradient was achieved it would not necessarily suit the regular users of the Hugo Austla Drive who seek the endurance style of exercise. It is recommended that suitable advisory signs be placed on the Hugo Austla Drive to make the road more friendly for walkers and runners and that no reinstatement be undertaken on the trail from the bottom to the top.

The short walk from the Three Mile day visit area to the waterholes is an easy and locally popular walk however only locals know where it is. This can easily be rectified by placement of a trail head sign and some simple way marking signs.

## Why is it Important?

It is important to provide short walking experiences that pick up on the features of the Five Rivers, Wyndham and the Kimberley. The views are special and if the trails were improved they would potentially become a focus for visitors to Wyndham.

The trails however have virtually disappeared into the landscape and only the rocks on the trail edge remain. The alignment of the western trail is sound other than erosion close to the lookout. The eastern trail requires some work. The trails need to be redefined and identified by trail head signs at both ends and by way marking with standard arrows along the length of the trails to keep walkers on track. The erosion can be rectified through remodelling of about 60 metres and inclusion of appropriate grade reversals to ensure water leaves the trail.

The upgrading of the two trails around the top of the Bastion can be undertaken by community work crews following basic training in trail construction and maintenance.

The Port Path requires some significant investment to get it back to a useable standard. Replacement with the same bitumen path will end up with a similar result due to water inundation and the movement of rock and soil across the trail.

A trail that is raised above the water level would reduce damage and could reduce the impact from landslips. This could be achieved by using a raised boardwalk arrangement which if constructed out of long lasting material such as concrete would reduce future maintenance issues. This structure would only be required adjacent to the areas subject to inundation. Some basic cost comparisons will be included in the estimated cost section (see below).

The Six Mile Community Trail is in good condition compared to the Port Path and requires some maintenance of potholes and breaking edges however the damaged bridge at the Six Mile Community is beyond repair. It is not feasible to repair the bridge and a new bridge to the same level as the road bridge should be considered.

All trails require trail head signs to describe what to be expected on the trails such as length and time and to make users aware of the skills and abilities required on the trail. The trail classification should be Class 3 on the Bastion and Class 2 on the Port Path (when it is restored). All trails require way marking unless like the Port Path the route is obvious. The Hugo Austla Drive will require additional advisory signs warning motorists that the roadway is regularly used by walkers runners and cyclists.



Image 19: Extensive Damage to Wyndham Port Path

## What needs to be done to deliver the Project?

The two Bastion trails need to be upgraded and maintained to Class 3 standard. This can be achieved with local community labour if they have appropriate training and supervision. The upgrading of these trails will require improvements to the lower car park to make the area more welcoming together with some restoration of the old quarry site and revegetation. The trail will require trail head signs and way marker posts with suitable arrows to ensure people don't lose their way and can enjoy the views without looking at their feet.

Further analysis of sustainability options for the Port Path need to be undertaken followed by community consideration of the preferred options.

Maintenance of the Six Mile Community Trail is required together with the replacement of the damaged river crossing.

Further community interest needs to be developed in providing maintenance and stewardship of the trails and further exploration of community interest is required prior to any downhill mountain bike trail on the Bastion.

A Wyndham Trails Sign Plan should be developed that provides the theme, branding and style of the signs and information as to sites for trail head, way marking and warning signs.



Image 20: Lost Trail Alignment with Rock Edging, Bastion Trails Wyndham

## **Estimated Cost**

Bastion Trails	
Trail maintenance – local work crews	TBA
Trail Head and Way marking Signs	\$6,000
Quarry restoration and revegetation – local work crews	TBA
Port Path and Six Mile Community Trails	
Port Path Options	
Concrete boardwalk trail (areas subject to inundation) approx. 2,500m	Approx \$1,260,000
Bitumen Spay seal raised areas out of inundation – forming \$66,000 + spray seal \$60,000	Approx \$126,000
Spay seal whole path	Approx \$410,000
Whole path spray seal will require removal of existing path	Approx \$50,000
Six Mile Community Trail	
Maintenance and repair	Approx \$50,000
Replacement pedestrian and cycle bridge	Approx \$90,000
Engineering and landscape architect costs	Approx \$50,000
Trail head and way marking signs	Approx \$4,000

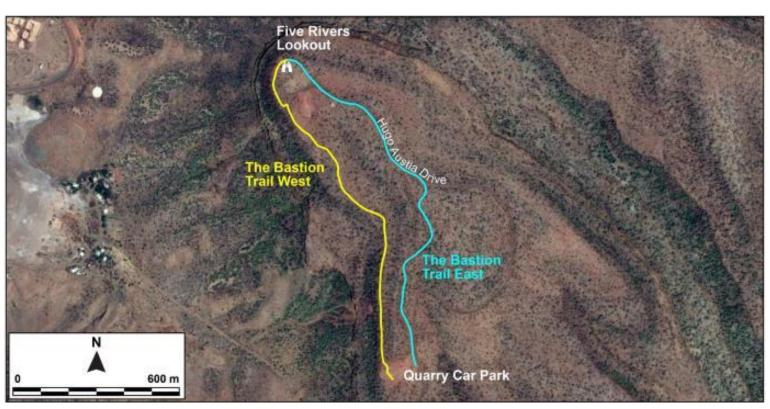
Map 6.5 Wyndham Port path



Map 6.6 Six Mile Community Path



6.7 The Bastion East and West Walking Trails to Five Rivers Lookout



## 6.6 Lake Argyle, Spillway Creek and Ord River

Lake Argyle is Western Australia's largest and Australia's second largest freshwater man-made reservoir by volume. The Lake, Ord River, Spillway Creek and the surrounding remote ranges provide the ideal setting for trail based experiences. The area is utilised for walking, water sports, guided overnight walking, mountain biking and for endurance events such as the Lake Argyle Adventure Race, an annual swim, paddle, run and mountain biking race.

Mountain biking takes place on the Rotary Lake Argyle Mountain Bike Track, a 4.95 km moderate grade track overlooking the lake.

Guided wilderness walking take place in the ranges that surround Lake Argyle and guided kayak trips take place from the dam wall to Kununurra.

Many people access the Spillway Creek for walking and fishing both on foot and by vehicle. The Spillway Creek Visitor Area has been closed for many years due to the significant public risk issues associate with the high flows around the outlet from Lake Argyle.

The distance and cost of getting to the East Kimberley and Lake Argyle area by visitors from the capital cities is a constraint on the development of future trail based experiences. There are initiatives being developed to encourage visitors from the capital cities including direct flights from Melbourne, these are expected to commence in 2018.

The Lake Argyle area is a popular recreation destination for the residents of the East Kimberley being 70 kilometres from Kununurra.

The development of a range of successful trails on Lake Argyle, around the hills and ranges and on the rivers outflowing from the Lake requires significant planning and assessment which is beyond the scope of this plan. It is recommended that further investigation and analysis of recreation tourism and trail opportunities be undertaken in the near future for Lake Argyle and the surrounding area.

## 6.7 Cockburn Ranges

A feasibility study was undertaken in 2013 (TRC Tourism 2013) for an iconic walk in the south-east part of the Cockburn Range lying west of Kununurra in the northern Kimberley. The area is bounded to the south by the northern end of the Gibb River Road and to the north of the Emma Gorge Resort. The land is currently part of the 4,000 square kilometre El Questro pastoral lease.

As part of the process for renewal of Western Australian pastoral leases, the Cockburn Range was surrendered from the El Questro lease in 2015 to become a national park jointly-managed by the Department of Biodiversity, Conservation and Attractions and the Balangarra Aboriginal Corporation.

While negotiations are yet to be concluded, it is proposed that an icon walk in the south-east Cockburn Range be established with two components:

- the Kimberley Wilderness Experience a fully guided fly-in and fly-out experience utilising quality tented or other semi-permanent accommodation at a base camp
- the Kimberley Trail an independent walk for well-equipped, self-sufficient walkers, potentially with overnight camping in small huts similar to the Bibbulmun Track.

## **7** Implementation Plan

This Implementation Plan contributes to the design, construction, management and promotion stages of the Shire of Wyndham East Kimberley Trail Program.

The Implementation Plan provides a number of stages (not necessarily placed in project timeline order) in the process to deliver great trail experiences identified within the Trails Master Plan. The Implementation Plan should be considered together with the current policies and procedures of the Shire and trail partners.

Stages	Rational	Implementation Actions
Trail Project Priorities	Priority action on trails will be governed by the priorities of the Shire and linkages to other Shire activities such as the East Lily Creek Precinct development. It is preferred to provide three recommended top priorities rather than ranking of importance as all trail projects proposed are considered vital to the Shire's future trail program. Priority is based on trail user demand, community benefit, visitor experiences and public risk.	Recommended Primary Trail Project Priorities:  1. The Celebrity Tree Park and Lakeside Trails  2. Kununurra Water Reserve Trails  3. Wyndham Port Path Trails.
Business Case	The Trails Master Plan includes information and analysis of trends and strategic context including economic development, tourism potential, demand for trails and recommended trail development. The Trails Master Plan also includes estimated investment, implementation and maintenance costs. This provides background for a more detailed business case that the Shire will undertake as part of the Shire's policy and procedures and funding submissions.	The Shire to consider the development of a detailed business case based on the Shire's asset procurement procedures and as a requirement of funding submissions process.
Governance Approvals Partnerships	The trail proposals cross a range of lands with the majority on Crown Land under the care and control of the Shire. The trails proposed across the Kununurra Water Reserve will however require approval from the Department of Water and Environmental Regulation (approval sought May 2017). A succinct Trails Management Plan (see below) and the development of a MOU between the land managers and the Shire would clarify the asset, risk and management responsibilities of partners.	Seek approval from land managers for trail access including the Department of Water and Environmental Regulation and clarify partnership arrangements including asset management, maintenance and risk responsibilities through MOU.
Consultation Community Support	The Shire plans to undertake comprehensive consultation to ensure the Trails Master Plan engages with the broadest cross section of the community and visitors. Community engagement should continue following the adoption of the Trails Master Plan to maintain enthusiasm and	Continue community engagement beyond the adoption of the Trails Master Plan to encourage ongoing support, partnerships and community stewardship for trail initiatives.

Stages	Rational	Implementation Actions
	support for the plans actions and to ensure community stewardship and volunteer contribution for trails. The Wyndham Port Path Trail will be a significant investment and will require input from the community on final design, construction and maintenance.	
Funding Opportunities	The Shire could potentially seek funds from a number of funding sources that may be available for promotion, capital and maintenance works of the trail projects. This list includes all levels of Government, corporate sponsors, community-government programs and the use of community volunteers.	The Shire will investigate a range of sources to contribute to all aspects of the Shire of East Kimberley Trails Program including promotion, capital and maintenance works associated with the trail projects.
	Trails must be recognised as a valuable investment for the future that will deliver a wide range of tangible benefits. The trail projects have potential to bring tourists and money into the Shire Wyndham East Kimberley if they are well planned and built, contain informative and appropriate interpretation, and are well promoted. Trails will stimulate the creation of jobs, and will significantly assist in the conservation and preservation of heritage (natural and cultural) throughout this area.	
	Lotterywest, Department of Local Government, Sport and Cultural Industries, Federal Government Department of Environment and Energy, and the Department of Infrastructure and Regional Development are some funding sources that are currently available. This list should NOT be taken to be full and final, as there are no doubt other sources not mentioned.	
Landscape Design Engineering	The proposed trail infrastructure is innovative by design to ensure a high level of sustainability, environmental protection and great visitor experiences including access to the wetland environment. The prefabrication and construction of a reinforced concrete wetland boardwalk will	Provide additional landscape, geotechnical and engineering assessment to integrate the wetland boardwalks into the waters of Lily Lagoon and Lake Kununurra.
	require additional landscape, geotechnical and engineering design to successfully integrate with the waters of Lily Lagoon and Lake Kununurra.	Refine the trail alignment for all trails prior to construction to maximise visitor experiences and
	Bitumen trails will require some further detailed trail alignment and specifications depending on soil type and drainage	minimise impacts from water flow.
	Compacted gravel will require grade reversal and drainage detail (good trail construction contractors can do this during construction phase).	

Stages	Rational	Implementation Actions
Design and - Construct  Prefabrication of wetland boardwalk  Engage appropriately skilled and qualified track construction teams	Cost estimates in the Trails Master Plan are based on Perth contractor rates. Mobilisation rates vary from \$60,000 to \$80,000 which is a significant additional project cost.  Investigation should be undertaken to establish cost effective local prefabrication of the concrete boardwalk through arrangements with local concrete fabricators and employment suppliers.  Future maintenance demands will be reduced through careful planning and good construction.	Investigate opportunities for local companies, employment providers and the MG Corporation to manufacture and construct the prefabricated wetland boardwalk.  Consider opportunities to employ and train local workers in the development of all aspects of the trails program.  Engage a skilled trail construction company to design and construct
		the quarry rubble trails south of Lakeside with an emphasis on good trail alignment understanding the user's needs, water management and maintenance planning.
		Consider engaging a skilled and qualified trail builder to induct and train local workers in the repair and maintenance of the Bastion Trails at Wyndham.
Trail Management Plans	A clear, concise Trail Management Plan is recommended to direct critical trail resources including trail maintenance.	Develop a Trails Management Plan with a key focus on trail monitoring and maintenance
Maintenance Plan	Defining the level of service required to maintain a trail is an important component of a Trail Management plan. The Level of Service is the	including site specific issues such as water weed management to ensure the trails meet users
Water Weed Management Water Reserve	defined service quality for a particular class of trail against which service performance may be	expectations, encourage use and are sustainable.
Water Quality Protection	measured.	
Stewardship Monitoring		
	Trail maintenance costs vary depending on conditions such as weather, soil types, construction standards, usage patterns, type of trail and whether the maintenance is outsourced at full professional trail contractor rates. The recommended use of reinforced concrete boardwalks would reduce future maintenance costs considerably. The total trail project would	

Stages	Rational	Implementation Actions
	involve some 13 kilometres of trail at an approximate establishment cost of \$4,400,000 requiring an approximate maintenance cost between \$26,000 and \$85,000 per year.	
	The Trail Management Plan should include specific management requirements such as water weed management, monitoring of trail use and user satisfaction and community engagement to encourage and support community ownership, maintenance and stewardship.	
Trail Information SWEK Brand Trail Sign Plans Interpretation	Visitors to the trails will seek signs and other media to direct, inform and to help interpret the surroundings. Important that the signs reflect a consistent SWEK Trails image or brand.  Signs are the most common form of communication with trail users, other forms of information technology through smart phones are becoming more available for trail information and interpretation. Trail information will only be effective if it:    is clearly written with a simple message	Consider developing a Trail Sign and Information Plan to promote the Shire of Wyndham East Kimberley Trails, present a familiar image or brand and to provide a consistent approach for visitors and trail users.  Consider with the Trail Sign and Information Plan an interpretation plan for the trails that integrates with the Shires Visitor Management Plans and reflects the special places and experiences on the range of SWEK Trails.
	require a level of planning which should include the development of a sign plan for the range of SWEK trails.	

The general principles of a Trail Sign Plan include:

Major Trailheads - located at central locations including visitor centres, car parks and visitor information centres. They communicate key trail information to visitors. Including trail grades, enabling selection of a trail best suited to the user's ability and interests and may provide interpretation.

Minor Trailheads – are located to identify the start point for trails or can be used as sectional trail heads on long distance trails to signify and provide information for the forthcoming section. They communicate the distance, classification, duration, terrain and safety information to the user (as above for major trail head). The function of trailhead signs is to orientate visitors and help them select a suitable trail. They are not intended to be interpretive but should provide a guide to the challenges and expectations for the trail ahead.

Trail Markers - provide the trail user with information about direction and occasionally include other information such as distance. Trail markers with trail information and direction signs across Australia need to comply with Australian Standards Walking Trail Classification and Signage (AS 2156.1). Mountain bike trail signs need to reflect level of difficulty and are detailed in the Draft Western Australian Mountain Bike Guidelines document.

https://parks.dpaw.wa.gov.au/connect/mountain-bike-guidelines-draft

Risk Management Signs - The trail manager in consultation with risk managers should decide if there is a need for the risk sign to be placed on the trail and the decision will be influenced by the grading of the trail. Risk signs can be basic standard recreational warning symbols (presented by a yellow triangle with black symbols and borders) or with increasing risk can be a more detailed sign using danger and warning headers with three potential messages to mitigate risk which include:

- a signal (DANGER or WARNING headers)
- > a statement of the exact nature of the risk
- how to avoid the risk (optional

Stages	Rational Implementation Actions
	Interpretive planning - for the SWEK Trails should fit within the Shire's business, marketing or visitor management plans. It is recommended that a SWEK Trails interpretation plan should include:
	What are the objectives or what the interpretation seeks to achieve?
	Who should be involved in the interpretive process?
	What are you interpreting?
	Who are you interpreting for?
	> What stories do you want to tell?
	> What media will you use?
	> How will your interpretation be implemented?
	> How will it be monitored and evaluated?
	> How will it be maintained?

## Appendix A. Useful Links

## **Walking Trail Classification Guide**

https://parks.dpaw.wa.gov.au/sites/default/files/docs/activities/users-guide-walks-classification-standards.pdf

## **Draft Western Australian Mountain Bike Management Guidelines**

https://parks.dpaw.wa.gov.au/connect/mountain-bike-guidelines-draft

## **Walking Trail Standards**

https://infostore.saiglobal.com/store/PreviewDoc.aspx?saleItemID=294324

